
# **Ground-Water Investigation Program June 21, 2011 Update**





Presented by John Wheaton <a href="mailto:jwheaton@mtech.edu">jwheaton@mtech.edu</a>

http://www.mbmg.mtech.edu/gwip/gwip.asp
Water Policy Interim Committee
June 21, 2011

## **Subjects for Today:**

- Review of GWIP
- Status of 2010-2011 projects
- Projects for 2012-2013
- A few of the lessons we have learned so far

#### **Review of GWIP**

The Problem Statement

Why was it formed?

Specific issues have been identified that need a unified Statewide approach

**Impacts to aquifers** from expanding demand (more wells)

**Protection** of senior water rights

**<u>Stream depletion</u>** - Groundwater management

**Water quality** impacts

Implementation of aquifer storage and recovery (ASR) in Montana

#### **Others**

## The Solution

#### **Step One:**

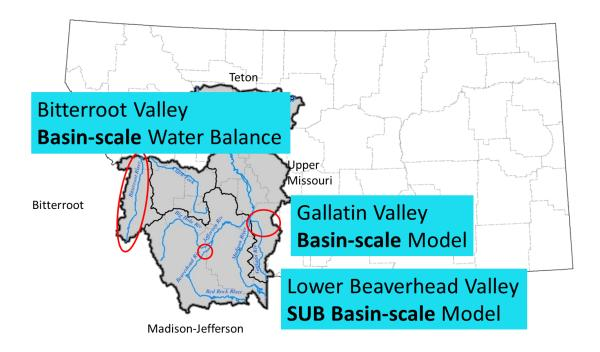
th

House Bill 831 (60 Legislature)

Funded three case studies

One – Time – Only

Provided updates to newly formed WPIC



The approach used in HB 831 studies worked

Results continue to be used

Demonstrated that a long-term program would be beneficial

But now there was a list of 39 projects

#### Step 2:

Montana 61 Legislature

**House Bill 52** 

Formed the Ground-Water Investigation Program (GWIP)

Proposed and supported by WPIC

Recognized need for small and intense studies in a structured program

Statewide and ongoing

Funded to complete 7 studies in first Biennium Local, sub-basin, very intensive, very focused Investigate specific groundwater questions

#### **Ground-Water investigation Program**

How it works:

Problem identified locally

Nominated to Ground Water Steering Committee

Projects ranked each biennium

Top 10 authorized to MBMG GWIP

Assign teams and design work plans in coordination with local groups

Update WPIC quarterly during Interims

At end of project, publish results

#### **Steering Committee: Assigns GWIP Projects**

#### **Voting members:**

**DNRC** 

DEQ

Dept of Agriculture

**State Library** 

#### Ex officio members from:

- (a) the legislative services division;
- (b) the board of oil and gas conservation;
- (c) the bureau of mines and geology;
- (d) a unit of the university system,
- (e) a county government,
- (f) a city, town, or city-county government,
- (g) principal federal agencies

#### **Governor appointees:**

- (i) agricultural water users;
- (ii) industrial water users;
- (iii) a conservation or ecological protection organization;
- (iv) the development community

#### **Ground-Water investigation Program**

#### **Project Approach:**

Refine Problem Statement
Design Work Plan
Data Collection
Interpretation
Report publication
GWIC
All results and data are immediately public

#### **Results:**

Science for decision making input for resource optimization

A far better and detailed understanding of the hydrogeologic system

Computer Model files passed on to other users

Hydrogeologic data available through the MBMG

**Ground-Water Information Center (GWIC)** 

All results and data are immediately public

Peer reviewed, published reports

#### **Project reports**

Project dependent:

Interpretive report; modeling report; plus data/technical report

Or together as a single volume

All will be released as MBMG publications

released first as OFR

some will then be replaced as formal publication

Electronic versions, GWIC data

Report reviews: all will be reviewed internal GWIP, MBMG, editorial

#### A brief chronology of GWIP during the first biennium:

2010-2011 Biennium - A review

Budget - \$4,200,000 per biennium
7 projects assigned in September, 2009
Started 5 then, and 2 more through January, 2010
OTO threat
500K budget cut
New Budget - \$3,700,000 per biennium (\$1,850,000 per year)
Met with Steering committee
Chose to continue all 7 anyway
OTO concern continues

#### 2011 Legislature -

OTO concern is removed

Base budget is now set at \$1,358,259 per year (\$2,716,518 per biennium)

Two annual fixed budgets — not a lump, 2-year budget Reduced flexibility that we would like to fix next session Projects: July 2009 – June, 2011

## Ground Water Investigation Program Projects Biennium 2009 - 2010

25-Sep-09																						
GWIP Prioritization N	Matrix																					
Name	RANKING	Subdivision	New wells	Closed Basin	Sprinkler	Water quality	Industrial	Agricultural	Population	Water class	Information	Complexity	Growth plan	Contentious	Ecological	Mitigation	Aquifer systems	Efficiency	Diversity	Controlled area	<u>Match</u>	SCORE
		rank 1- 5	rank 1- 5		rank 1- 5		rank 1- 5	rank 1- 5	rank 1- 5	rank 1- 5				5=Yes 1=No	5=Yes	1=Yes			Complex=3 simple=1	5=Yes 1=No	Attract match= 3, no=0	
North Hills	1	4	. 2	1 5	5 2	5	1	2	5	3	3	3	1	5	1	3	3	3 3	3		3	64
Four Corners	2	4	. 4	1 5	5 5	5	1	3	5	3	2	. 2	2 1	5	1	3	1	. 3	3	. 1	. 3	60
Belgrade	3	4	. 2	1 5	5 5	5	1	3	5	3	1	. 2	2 1	5	1	3	1	1 3	3	. 1	١ 3	59
Lower BH River <b>W</b> est	4	1	2	2 5	5 5	1	1	5	1	3	3	3	1	5	5	3	3	3 3	3	. 1	. 3	57
Scratch Gravel Hills	5	4	. 2	1 5	5 2	5	1	1	5	3	1	. 3	1	5	1	3	3	3 3	3	. 1	3	57
Florence	6	4		1 5	5 5	1	1	4	3	3	2	. 2	1	5	5	3	3	3 3	2	. 1	0	57
Flathead Valley	7	4		1 1	. 3	1	1	4	5	3	3	3	1	5	5	3	3	3 3	2	. 1	. 0	55

#### Projects: July 2009 – June, 2011

- 1. North Hills Technical work and computer model completed, **report is in review**
- 2. Four Corners Finishing computer modeling and preparing report for review
- 3. Belgrade Finishing computer modeling and preparing report for review
- 4. Lower Beaverhead River West Finishing computer modeling, the next report for reviewers
- 5. Scratchgravel Technical work and computer model completed, **report is in review**
- 6. Florence Delayed startup, transient computer modeling is nearing completion; report writing will be in late summer.
- 7. Flathead Valley deep aquifer Delayed startup, final field work is finishing now, report writing and review in late summer and early fall.

## Projects: July 2011 – June, 2013 Top ten - 4 or 5 will be undertaken

## Ground Water Investigation Program Projects Biennium 2011 - 2012

																		0	
																		0	
																		01	
												200000000000000000000000000000000000000						01	
		<b>.</b>																01	-
		<b>.</b>																	
				의	의								<u>2010</u>			010	nmitted 2010	equested 20	2010
County	RANKING	Subdivision 2010	New wells 2010	Closed Basin 207	Water quality 201	Industrial 2010	Agricultural 2010	Population 2010	Water class 2010	Information 2010	Complexity 2010	Frological	Aquifer systems	Efficiency 2010	Diversity 2010	Controlled area	Match Funds col	Matching funds r	TOTAL SCORE 2010
		rank 1-5	rank 1-5					rank 1-5	rank 1-5	rank 1-3		rank 1-	basin=1 bedrock =2	score (+ or - for tie	x=3 simple=				
					CONTRACTO							**************************************				- CONTROL CONT			
	-																		
	1	3	. 5	5	5	2	5	2	4	3	2	1	1		3	0	0	ı C	41
ו	2	1	2	. 5	5	1	5	1	4	2	2	3	1		2	0	5	, 2	. 41
	3	3	. 5	5	5	2	5	2	4	3	1	3	1		1	0	0	. 0	40
	4	4	. 5	5	0	3	5	4	4	1	2	1	3		3	0	0	. 0	40
	_				_	_	_		2.5		2					_			
	5	1	1	0	5	5	5	1	3.5	3	3	2.5	2		2	5	0		39
	6	3	3.5	5	5	1	5	2.5	4	2	1	2	1		3	0	0	С	38
	7	5	5	0	0	2	0	4	5	1	2	4	2	***************************************	2	0	5	C	37
one	8	3	. 4	. 0	5	1	0	5	4	3	2	1	1		2	0	5	, 0	36
lark/ iter	9	3	3.5	5 5	5	1	5	2	4	1	2	2.5	1		1	0	0	C	36
•		Δ			5	1	0			1					2	0			
se iv	ark/	1 2 3 4 ebud/P yer 5 6 7 ne 8 ark/	rank 1-5  1 3 2 1 3 3 4 4 ebud/P ver 5 1 6 3 7 5 ne 8 3 ark/ ver 9 3	rank 1-5 rank 1-5  1 3 5  2 1 2  3 3 5  4 4 5  ebud/P ver 5 1 1  6 3 3.5  7 5 5  ne 8 3 4  ark/ ver 9 3 3.5	1   3   5   5   1   No   1   No	rank 1-5 rank 1-5 1=No 5=Yes 0=No  1 3 5 5 5 2 1 2 5 5 3 3 5 5 5 4 4 5 5 0 ebud/P ver 5 1 1 0 5 6 3 3.5 5 5 7 5 5 0 0 ne 8 3 4 0 5 ark/ ter 9 3 3.5 5 5	rank 1-5 rank 1-5   5=Yes   5=Yes   0=No   rank 1-5   1=No   1=No   1=No   rank 1-5   1=No   1=No   rank 1-5   1=No   1=No   rank 1-5   1=No   1=No   rank 1-5   1=No   rank 1-	rank 1-5 rank 1-5 rank 1-5	rank 1-5 rank 1-5 1=No 0=No rank 1-5 0=No ra	rank 1-5   rank 1-5	rank 1-5         rank 1-5         5=Yes 1=No         5=Yes 0=No         rank 1-5         5=Yes 0=No         rank 1-5         rank 1-5	Frank 1-5 rank 1-5 rank 1-5 rank 1-5 rank 1-5 rank 1-3 ra	Frank 1-5 rank 1-3 rank 1-5 rank 1-3 ra	Sebudy   Septential Content   Septential Content	No score (+ or - for tiebedrock)   No score (+ or	No basin	Service   Serv	Series   S	No   No   No   No   No   No   No   No

#### 2012 - 2013 Biennium

2011 Legislature – Base budget is now set at \$1,358,259 per year (\$2,716,518 per biennium)

Two annual fixed budgets — not a lump, 2-year budget Reduced flexibility that we would like to fix next session

#### **Projects:**

Staggered start up, due in part to 2010 budget cuts and delayed starts. Allow more efficient processing and report reviewing.

Not all projects are equal duration.

#### Starting Now -

Stevensville – Evaluations to prepare for replacing surface water withdrawals with groundwater.

Boulder – Groundwater / Surface-water interaction, and possible ASR

Manhattan / Church Hill – Groundwater / surface-water interaction, land use changes, irrigation wells

#### Start October, 2011 -

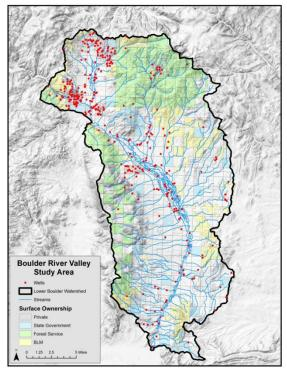
Hamilton – Land use changes, decrease in irrigation recharge, groundwater availability

#### **Start July, 2012 –**

Coalbed Methane – Develop modeling for potential aquifer drawdown for CBM development scenarios

#### Boulder River Valley Groundwater Investigation:

The Montana Bureau of Mines and Geology (MBMG) Groundwater Investigations Program (GWIP) has been asked to conduct a groundwater study of the Boulder River Valley. The purpose of GWIP is to investigate specific local groundwater issues. More information on GWIP is available at <a href="http://www.mbmg.mtech.edu/gwip/gwip.asp">http://www.mbmg.mtech.edu/gwip/gwip.asp</a>.



It is believed that the alluvial aquifer of the Boulder River provides baseflow to the Boulder River. In its current state, the Boulder River often runs dry in the late summer, eliminating the ability to irrigate, even for senior water rights holders. As such, there are concerns that continued approval of exempt wells in the watershed will adversely impact senior water rights holders. The DEQ is also currently developing a TMDL for metals, sediment and temperature in the Boulder River. This GWIP study will examine the flux of water between the alluvium and the river, the magnitude of impacts that would be expected from existing and potential housing developments in the watershed, and the potential for increasing water availability throughout the year. Water quality samples will also be collected from groundwater and surface waters in the study

This will be a two year study, running from July 1, 2011 to June 30, 2013. The area of

study will be the Lower Boulder River Watershed from Boulder to Cardwell (USGS Watershed 1002000605), with the focus being on the alluvial aquifer along the Boulder River.

For the initial phase of the project, wells will be inventoried, and surface water sites (including on irrigation ditches) will be established. Additional wells may be installed where data is needed. These sites will be used to establish a monitoring network. If you know of a site to include, please let us know.

#### Contact:

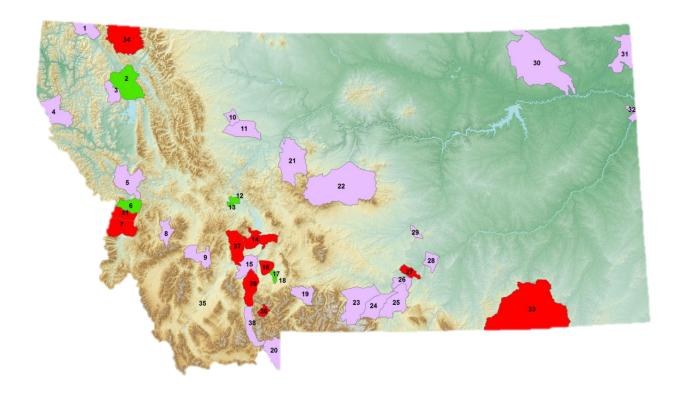
Andrew Bobst – Project Manager 406-496-4409 (office); 406-490-8891 (cell) abobst@mtech.edu

#### Website:

http://www.mbmg.mtech.edu/gwip/gwip.asp



#### Nominated GWIP Project areas, approximate locations



Map numbers for nominated projects. Green = 2010-2011; Red = 2012-2013; Recent additions are not shown on map.

2 Flathead Valley

6 Florence

12 North Hills

13 Scratchgravel Hills

17 Belgrade

**18 Four Corners** 

35 Lower Beaverhead W.

7 Hamilton

14 Townsend, Toston

16 Manhattan

**27 West Billings** 

33 Coalbed methane

34 NF Flathead

36 Big Sky

37 Boulder River

39 Madison Valley Ennis to

**Three Forks** 

**41 Stevensville Bitterroot** 

1 Eureka

3 Smith Valley

4 Noxon

5 Missoula Valley

8 Georgetown Lake,

Philipsburg

9 Summit Valley

10 Priest Butte Lk

11 Greenfi eld Bench

15 Three Forks

19 Pine Creek

20 W. Yellowstone

21 Belt, Monarch

21 Doit, Monardi

22 Little Belt Mts23 Stillwater Valley

24 Rock Creek

25 Pryor Mts

26 Park City

28 East Billings

29 Roundup

30 Flaxville Gravels

31 Clear Lake

32 Sidney

38 Madison Valley Quake

Lake to Ennis

40 Jefferson Valley

41 Yellowstone Park/ Madison

Limestone

42 Fox Hills aquifer/Bakken

43 Wise River

44 Shields Valley

## **Ground Water Investigation Program - Update June 21, 2011**

A Few of the Lessons Learned so far



#### Information from 4 projects:

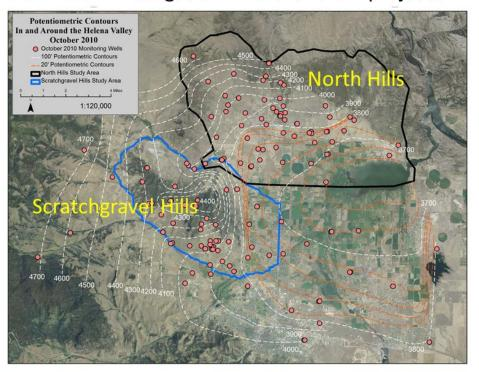
North Hills

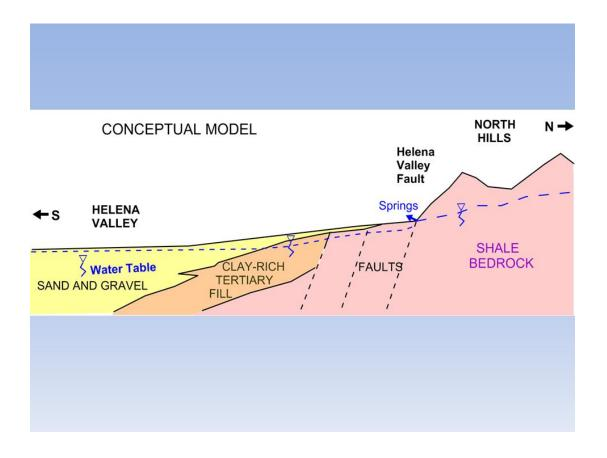
Scratchgravel Hills

Bozeman (Belgrade and Four Corners)

Dillon

## Ground Water Investigation - Helena area projects



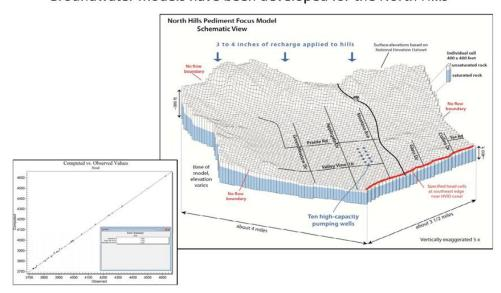


### **North Hills Groundwater Investigation**

- Groundwater flow is from the surrounding Hills to Lake Helena
- Much of the Study Area shows no water level declines
- An area above the Helena Valley Ditch, and immediately west of the Interstate is showing sustained drawdown
- The bedrock aquifers are less productive than Tertiary materials or Quaternary alluvium
- Bedrock faults can form barriers to flow and/or subsurface fractured rock reservoirs
- Groundwater Quality is typically suitable for household use (1 sample exceeded MCL for Nitrate)

## North Hills Groundwater Investigation

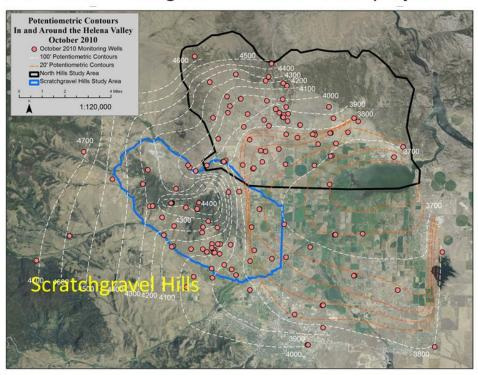
• Groundwater models have been developed for the North Hills



## North Hills Groundwater Investigation

- The Groundwater Models Can be Used to:
  - Evaluate the long term effects of existing and proposed development
    - · Water availability
    - Size and Magnitude of drawdown cone
    - Impacts to surface water flows (Lake Helena)
    - · Contaminate transport
  - Evaluate the potential effects to Groundwater from:
    - · Drought
    - · Wet periods
    - · Changes in Land Use
      - Methods of Irrigation
      - Ditch Management
      - Fields to Houses

### Ground Water Investigation - Helena area projects

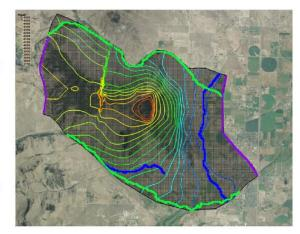


#### Scratchgravel Hills Groundwater Investigation

- Groundwater recharge for the CGWA is local
- · There are not currently areas of water level declines
- Some individual wells have declined; however this appears to be due to poor aquifer conditions and over pumping at each site rather than area wide water level decline.
- The bedrock aquifers are less productive than the Quaternary alluvium. The Helena Formation and the Granite are particularly poor.
- Bedrock faults form barriers to flow
- Groundwater Quality is typically suitable for household use.
  - MCLs exceeded for:
    - Nitrate Septic (3 sites)
    - Uranium Alteration near igneous bodies (1 site)
    - Arsenic Alteration along Bald Butte Fault Zone (1 site)

#### Scratchgravel Hills Groundwater Investigation

- Groundwater models have been developed for the Scratchgravel Hills
- They show that a high density development in the area of Cornerstone Estates obtaining its water from the bedrock would result in substantial drawdown
- Similar to North Hills, the models will allow for future scenarios to be evaluated.



#### **Belgrade and Four Corners**

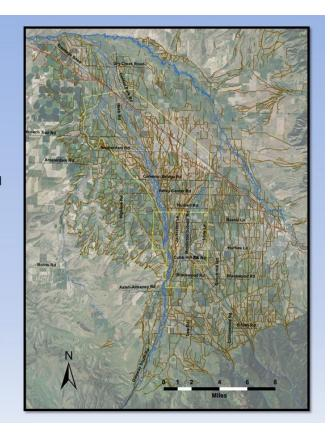
#### **Gallatin Valley Hydrology**

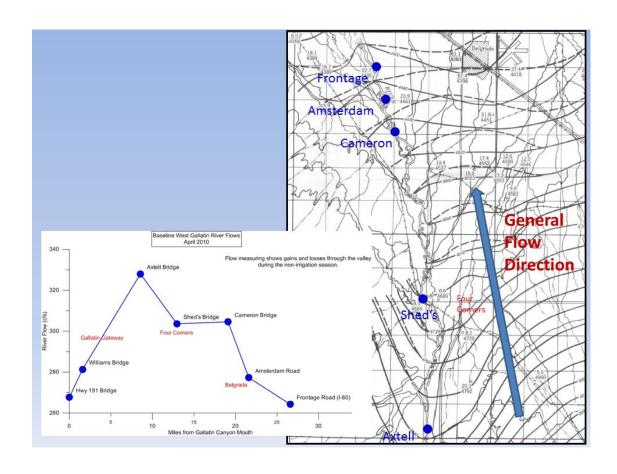
**Forty five** surface water diversions on the West Gallatin River

More than **2,000 miles** of canals and ditches were present in the Gallatin Valley during the 1950's

Irrigated land has decreased by **20%** from 2002 -2007, from 101,823 - 81,651 acres.

Ground water development from 2002-2007 increased in the Gallatin Valley by **23%**, from 12,064 – 14,865 wells.





## Beaverhead River

#### Dillon to Beaverhead Rock

- Observations of chemistry and water elevation data at two sites along the East Bench and West Side Canals show a connection between groundwater and canal water.
- Volcanic rock on the West Bench is a high yield aquifer. Previous water rights investigations indicate a confined aquifer. However, an aquifer test showed that this aquifer is not confined and it is directly connected to the overlying sediments.
- This aquifer test, performed by pumping a high capacity irrigation well, also showed a connection to surface water down gradient from the pumped well.
- Water isotopes results indicate groundwater upwelling in the Dillon and Beaverhead Rock areas. These are natural 'pinch' points in the topography.

