By the Numbers: Richland County

A comparison of Richland County in five proposed redistricting plans

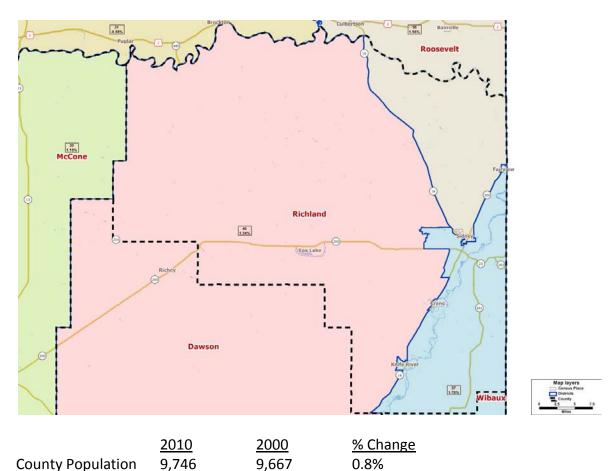
Montana Districting and Apportionment Commission Post Office Box 201706 Helena, MT 59620-1706

> Phone: 406-444-5367 Fax: 406-444-3036

Email: <u>districting@mt.gov</u> Website: <u>www.leg.mt.gov/districting</u>

Communities Plan

Theme: Integrates Montana communities of interest within multiple criteria



Proposed	Districts:	3 total

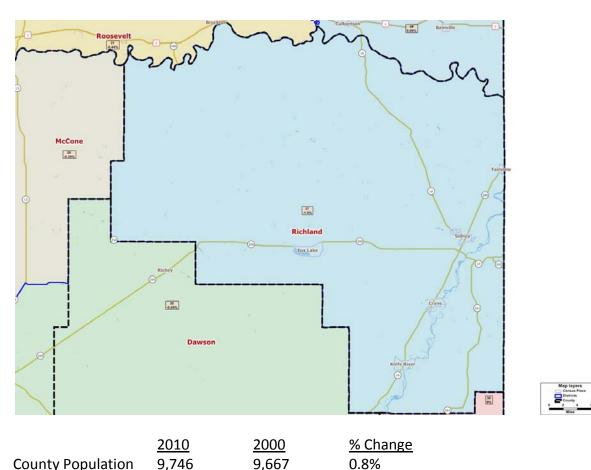
Proposed District Number	Total Population	Deviation*	# of People in District from Richland County
36	10,048	1.56%	5,870
37	10,070	1.78%	2,815
40	10,027	1.34%	1,061

*Ideal house district size after 2010 Census: 9,894 people

Other counties included in proposed house district (# of people) 36 – Roosevelt (1,578), Sheridan (2,600) 37 – Carter (1,160), Custer (596), Fallon (2,890), Powder River (814), Prairie (1,179), Wibaux (1,017) 40 – Dawson (8,966)

Deviation Plan

Theme: Emphasize the criterion on relative population equality between the districts



County Population	9,740	

Proposed Districts: 1 total

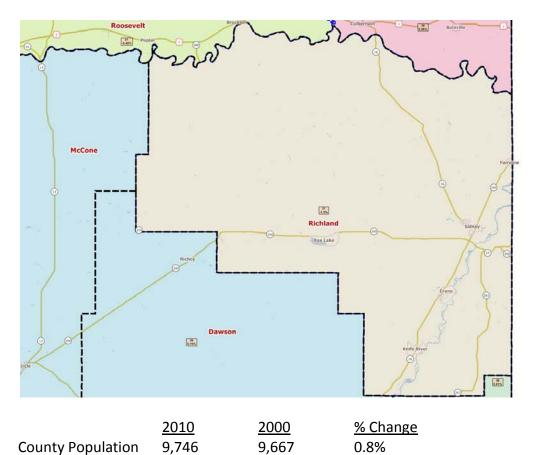
Proposed District Number	Total Population	Deviation*	# of People in District from Richland County
37	9,746	-1.50%	9,746

*Ideal house district size after 2010 Census: 9,894 people

Other counties included in proposed house district (# of people) 37 - None

Existing Plan

Theme: Use the existing legislative district lines as a starting point for new lines



	Map	layers	
	Cer	Isus Plac	
	Dist	tricts	
	Ces	anity .	
۰.	2	4	8
-	10.00	_	

Proposed Districts: 1 total

Proposed District Number	Total Population	Deviation*	# of People in District from Richland County
37	9,746	-1.50%	9,746

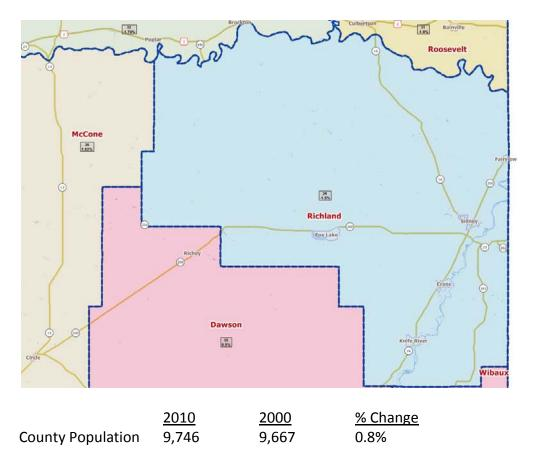
*Ideal house district size after 2010 Census: 9,894 people

Other counties included in proposed house district (# of people) 37 – None



Subdivision Plan

Theme: Attempt to keep political subdivisions intact





Proposed Districts: 1 total

Proposed District Number	Total Population	Deviation*	# of People in District from Richland County
34	9,746	-1.50%	9,746

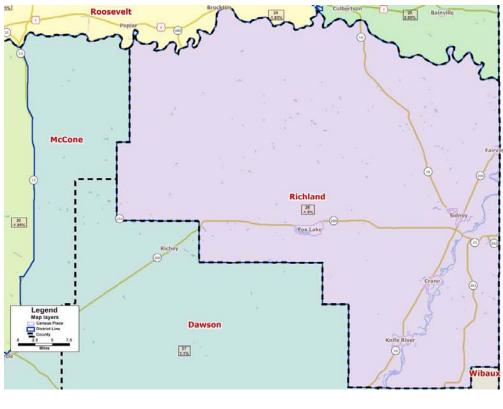
*Ideal house district size after 2010 Census: 9,894 people

Other counties included in proposed house district (# of people) 34 - None



Urban Rural Plan

Theme: Emphasize clear lines between population centers and rural areas



	<u>2010</u>	<u>2000</u>	<u>% Change</u>
County Population	9,746	9,667	0.8%

Proposed Districts: 1 total

Proposed District Number	Total Population	Deviation*	# of People in District from Richland County
26	9,746	-1.50%	9,746

*Ideal house district size after 2010 Census: 9,894 people

Other counties included in proposed house district (# of people) 26 - None

