# By the Numbers: Deer Lodge County

A comparison of Deer Lodge County in five proposed redistricting plans

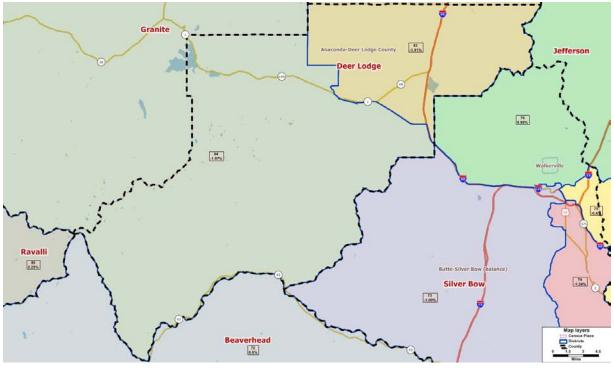
#### Montana Districting and Apportionment Commission Post Office Box 201706 Helena, MT 59620-1706

Phone: 406-444-5367 Fax: 406-444-3036

Email: <u>districting@mt.gov</u> Website: <u>www.leg.mt.gov/districting</u>

## **Communities Plan**

Theme: Integrates Montana communities of interest within multiple criteria



	<u>2010</u>	<u>2000</u>	<u>% Change</u>
County Population	9,298	9,417	-1.3%

#### Proposed Districts: 2 total

Proposed District Number	Total Population	Deviation*	# of People in District from Deer Lodge County
83	9,705	-1.91%	3,718
84	9,699	-1.97%	5,580

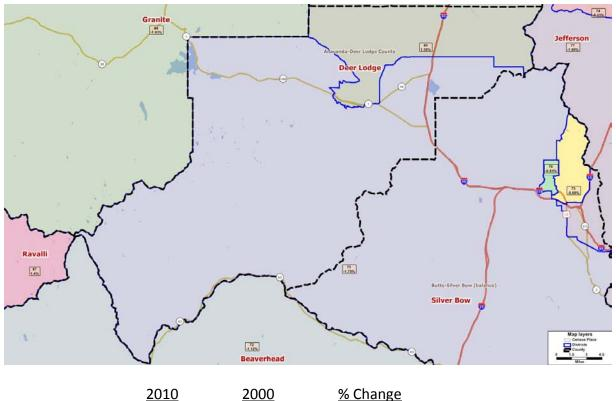
\*Ideal house district size after 2010 Census: 9,894 people

Other counties included in proposed house district (# of people) 83 – Powell (5,987) 84 – Granite (3,079), Powell (1,040)



## **Deviation Plan**

Theme: Emphasize the criterion on relative population equality between the districts



	2010	2000	<u>% Chai</u>
<b>County Population</b>	9,298	9,417	-1.3%

Proposed Districts: 2 total

Proposed District Number	Total Population	Deviation*	# of People in District from Deer Lodge County
73	9,721	-1.75%	3,135
85	10,031	1.38%	6,163

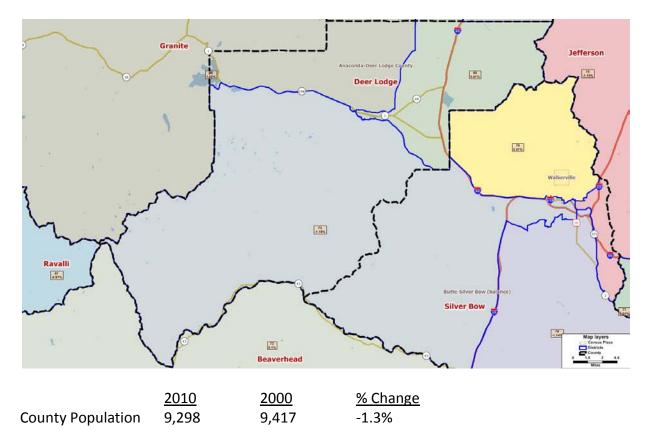
\*Ideal house district size after 2010 Census: 9,894 people

Other counties included in proposed house district (# of people) 73 – Silver Bow (6,586) 85 – Powell (3,868)



#### **Existing Plan**

Theme: Use the existing legislative district lines as a starting point for new lines



#### Proposed Districts: 3 total

Proposed District Number	Total Population	Deviation*	# of People in District from Deer Lodge County
73	9,777	-1.18%	693
85	9,980	0.87%	6,362
86	10,044	1.52%	2,243

\*Ideal house district size after 2010 Census: 9,894 people

Other counties included in proposed house district (# of people)

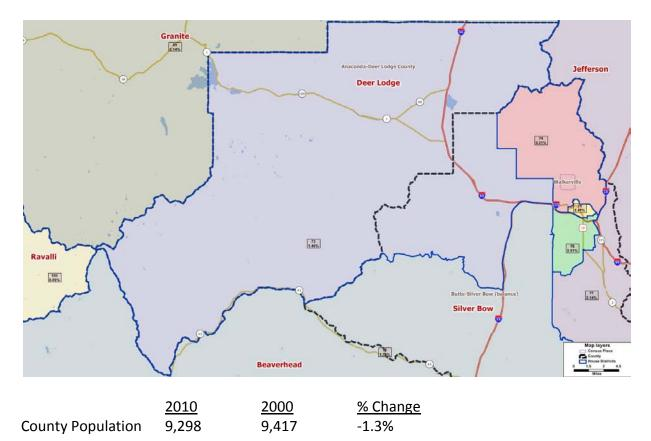
73 – Silver Bow (9,084)

85 – Powell (3,618)

86 – Granite (3,079), Missoula (1,763), Powell (2,959)

## **Subdivision Plan**

Theme: Attempt to keep political subdivisions intact



Proposed Districts: 1 total

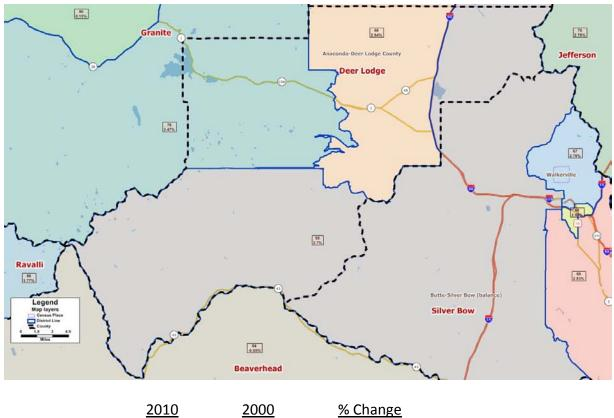
Proposed District	Total Population	Deviation*	# of People in District
Number			from Deer Lodge County
73	10,040	1.48%	9,298

\*Ideal house district size after 2010 Census: 9,894 people

Other counties included in proposed house district (# of people) 73 – Silver Bow (742)

## **Urban Rural Plan**

Theme: Emphasize clear lines between population centers and rural areas



	<u>2010</u>	<u>2000</u>	<u>% Chang</u>
County Population	9,298	9,417	-1.3%

#### Proposed Districts: 3 total

Proposed District Number	Total Population	Deviation*	# of People in District from Deer Lodge County
65	10,161	2.70%	136
66	10,185	2.94%	7,630
78	10,138	2.47%	1,532

\*Ideal house district size after 2010 Census: 9,894 people

Other counties included in proposed house district (# of people)

65 – Powell (3,043), Silver Bow (6,982)

66 – Powell (2,555)

78 – Granite (2,034), Lewis and Clark (2,326), Missoula (2,817), Powell (1,429)