Overview of Communities 100 Plan

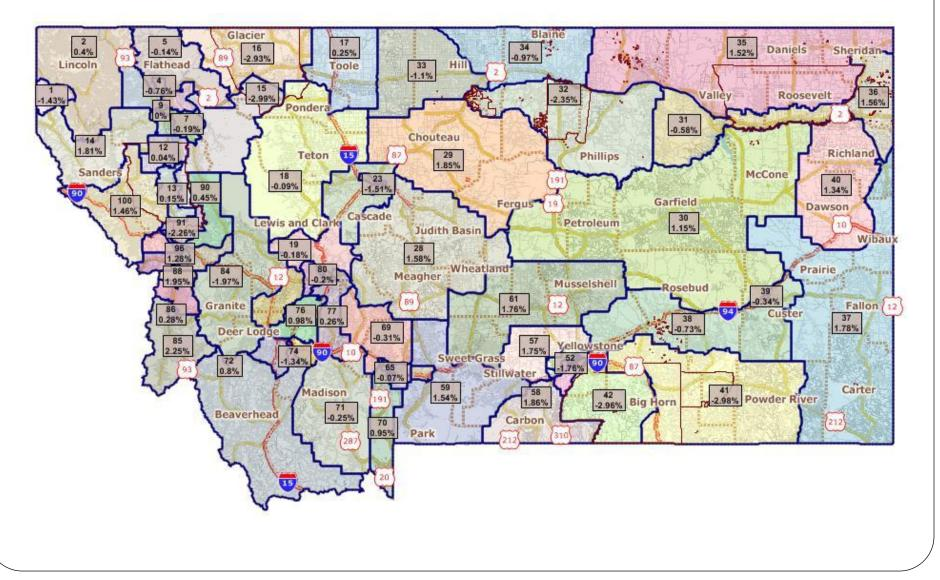
Commissioners Joe Lamson and Pat Smith February 17, 2012

Communities 100

Theme:

Integrates Montana communities of interests within multiple criteria

Communities 100 - Statewide



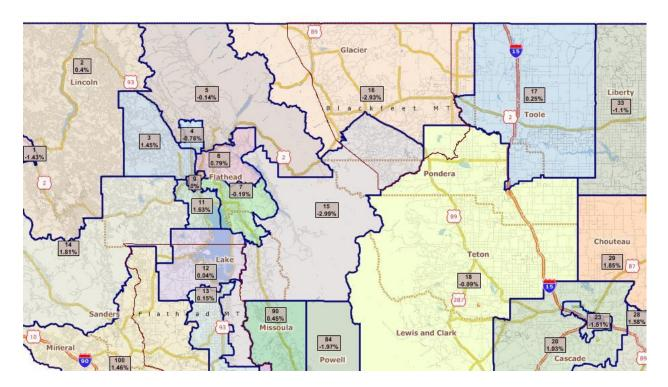
Communities 100 – Statewide

- Overall range: 5.25% (519 people)
- Largest district: 10,117 people (2.25% deviation)
- Smallest district: 9,598 people (-2.99% deviation)
- Mean deviation: 1.18% (116.89 people)

Proposed District	Total Population	% Deviation	Any Part Indian Population	Percentage of Population	Voting Age Indian Population	Percentage of Voting Age Population	Percentage Voting Age Population, 2000 (Current HD)
15	9,598	-2.99%	6,209	64.69%	3,832	58.89%	51.92% (HD15)
16	9,604	-2.93%	6,808	70.89%	4,408	67.04%	65.74% (HD16)
31	9,837	-0.58%	6,845	69.58%	4,140	62.47%	59.56% (HD31)
32	9,661	-2.36%	6,402	66.27%	3,839	59.92%	55.76% (HD32)
41	9,599	-2.98%	6,098	63.53%	3,606	56.88%	57.30% (HD41)
42	9,601	-2.96%	5,913	61.59%	3,589	54.82%	55.20% (HD42)

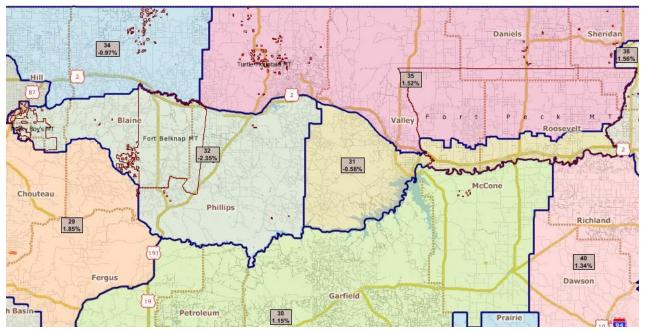
District 15 – portions of Flathead Reservation and Blackfeet Reservation (existing district 15)

District 16 – Blackfeet Reservation; includes north part of Cut Bank (existing district 16)



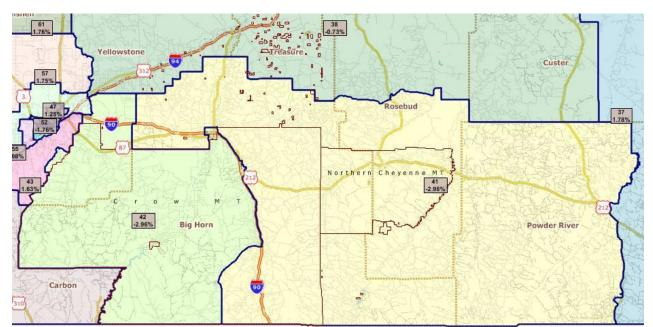
District 31 – Fort Peck (existing district 31)

District 32 – Rocky Boy's Reservation and Fort Belknap (existing district 32)

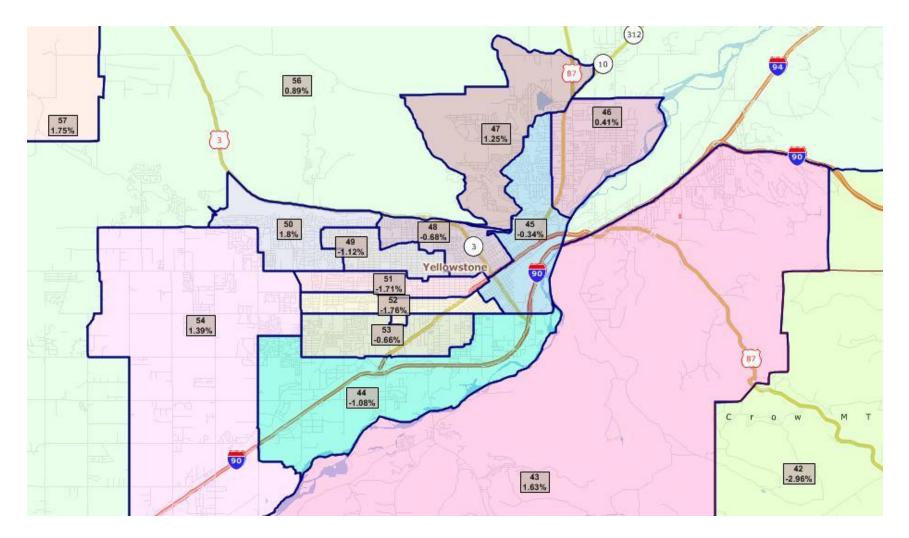


District 41 – Northern Cheyenne Reservation, southern Rosebud Co., western Powder River Co., and eastern Crow Reservation, including Wyola (existing district 41)

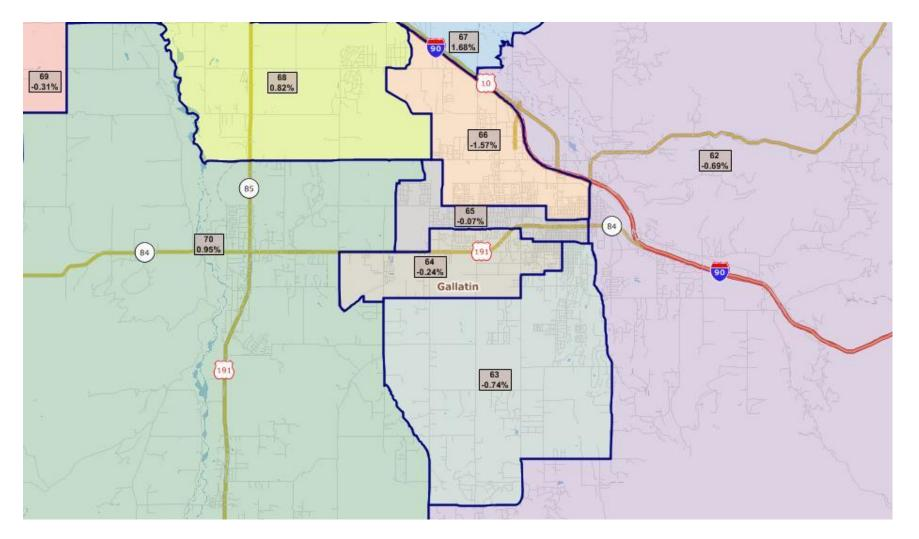
District 42 – Crow Reservation and western Big Horn Co., including Hardin (existing district 42)



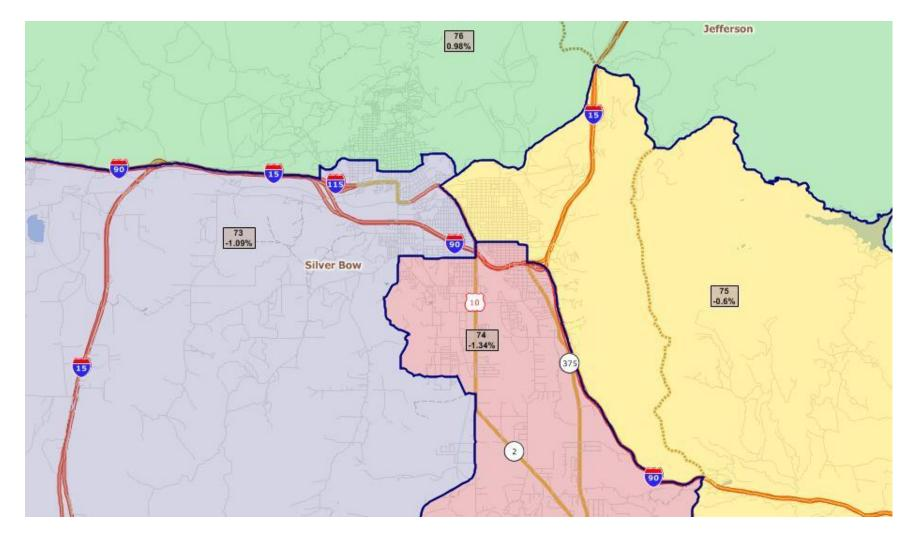
Communities 100 - Billings



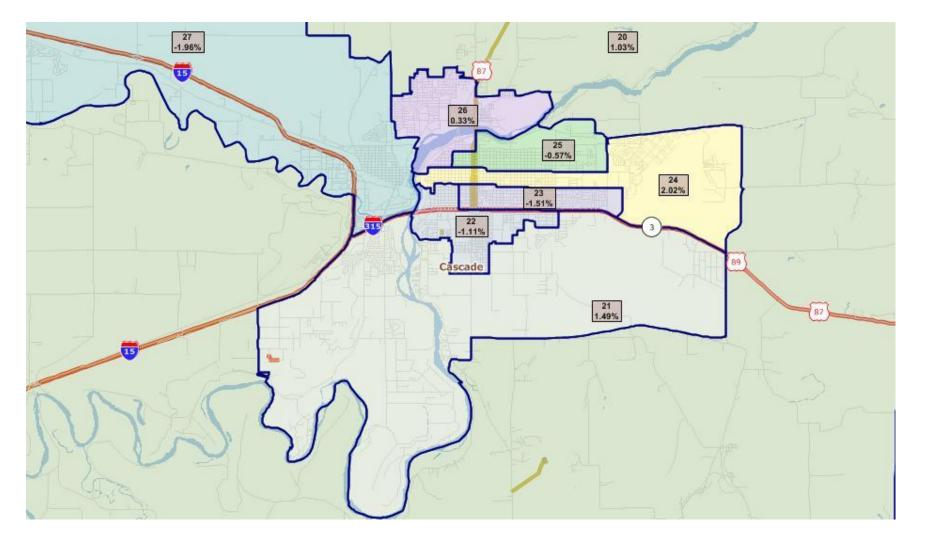
Communities 100 - Bozeman



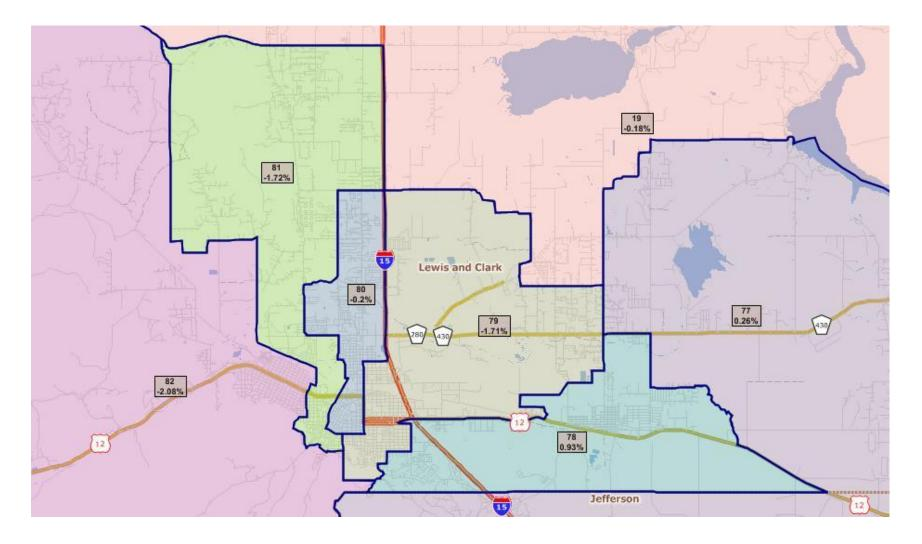
Communities 100 – Butte



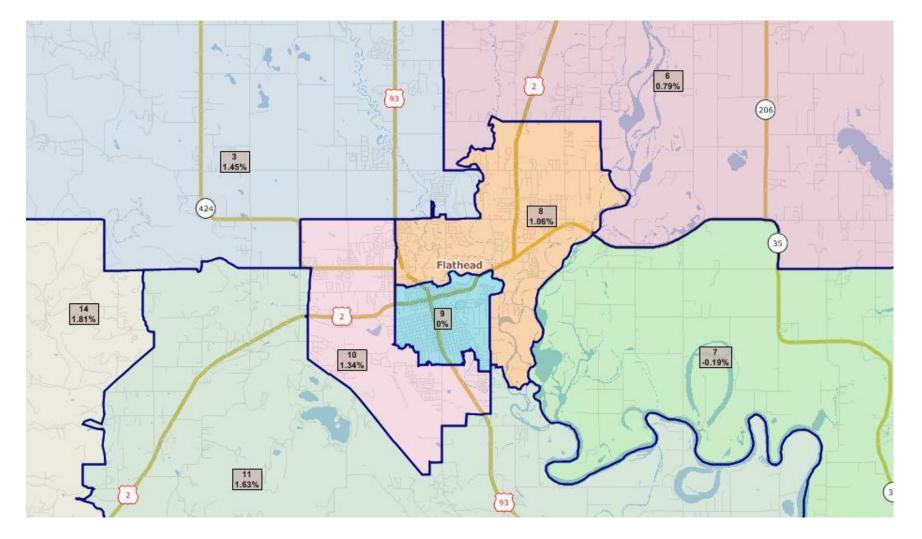
Communities 100 – Great Falls



Communities 100 - Helena



Communities 100 - Kalispell



Communities 100 - Missoula

