Legislative Environmental Policy Office

SJ15 Public Land Management Study

Land Management by County

Prepared May 2013 for the ENVIRONMENTAL QUALITY COUNCIL

By the Montana Natural Heritage Program

Published By Montana Legislative Services Division P.O. Box 201706 Helena, MT 59620-1706 www.leg.state.mt.gov (406) 444-3064 FAX: (406) 444-3036

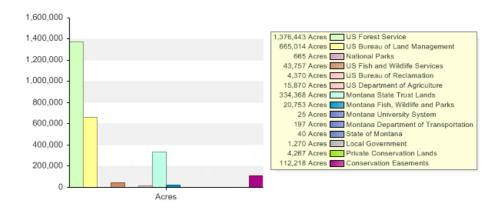


Legislative Services Division

Report generated 5/28/2013 2:38:02 PM



BEAVERHEAD County - 3,565,837 Acres (3.79% of Montana)



Land Management Summary

🗉 🚞 Public Lands	2,462,772 Acres (69%)
🗉 🛅 US Forest Service	1,376,443 Acres (39%)
🗉 🛅 US Bureau of Land Management	665,014 Acres (19%)
🗉 🚞 National Parks	665 Acres (<1%)
🗉 🛅 US Fish and Wildlife Services	43,757 Acres (1%)
🗉 🛅 US Bureau of Reclamation	4,370 Acres (<1%)
🗉 🛅 US Department of Agriculture	15,870 Acres (<1%)
🗉 🛅 Montana State Trust Lands	334,368 Acres (9%)
🗉 🛅 Montana Fish, Wildlife and Parks	20,753 Acres (<1%)
🗉 🛅 Montana University System	25 Acres (<1%)
🗉 🛅 Montana Department of Transportation	197 Acres (<1%)
🗉 🛅 State of Montana	40 Acres (<1%)
🗄 🚞 Local Government	1,270 Acres (<1%)
🗉 🚞 Private Conservation Lands	4,267 Acres (<1%)
Conservation Easements	112,218 Acres (3%)
Private Lands or Unknown Ownership	1,098,798 Acres (31%)

Citation for this report:

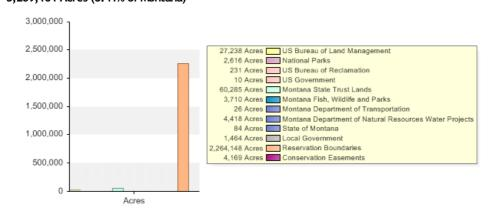
Montana Land Management Summary - BEAVERHEAD County

Natural Heritage Map Viewer. Montana Natural Heritage Program.

Retrieved on May 28, 2013, from http://mtnhp.org/mapviewer/LandManagementReport.aspx?v=0&d=BEAVERHEAD



BIG HORN County - 3,209,101 Acres (3.41% of Montana)



Land Management Summary

🗉 🚞 Public Lands	100,082 Acres (3%)
🗉 🛅 US Bureau of Land Management	27,238 Acres (<1%)
🗉 🚞 National Parks	2,616 Acres (<1%)
🗉 🛅 US Bureau of Reclamation	231 Acres (<1%)
🗉 🛅 US Government	10 Acres (<1%)
🗉 🚞 Montana State Trust Lands	60,285 Acres (2%)
🗉 🚞 Montana Fish, Wildlife and Parks	3,710 Acres (<1%)
🗉 🛅 Montana Department of Transportation	26 Acres (<1%)
🗉 🛅 Montana Department of Natural Resources Water Projects	4,418 Acres (<1%)
🗉 🚞 State of Montana	84 Acres (<1%)
🗉 🛅 Local Government	1,464 Acres (<1%)
🗄 🚞 Reservation Boundaries	2,264,148 Acres (71%)
E Conservation Easements	4,169 Acres (<1%)
Private Lands or Unknown Ownership	844,871 Acres (26%)

Citation for this report:

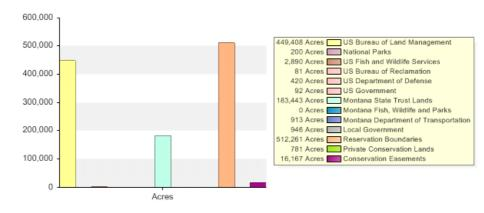
Montana Land Management Summary - BIG HORN County Natural Heritage Map Viewer. Montana Natural Heritage Program.

Retrieved on May 28, 2013, from http://mtnhp.org/mapviewer/LandManagementReport.aspx?v=0&d=BIG HORN

Report generated 5/28/2013 2:38:07 PM



BLAINE County - 2,712,655 Acres (2.88% of Montana)



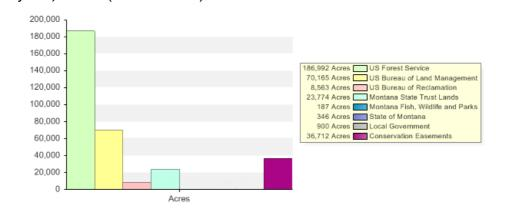
Land Management Summary

🖃 🚞 Public Lands	638,393 Acres (24%)
🗉 🛅 US Bureau of Land Management	449,408 Acres (17%)
🗉 🚞 National Parks	200 Acres (<1%)
🗉 🛅 US Fish and Wildlife Services	2,890 Acres (<1%)
🗉 🛅 US Bureau of Reclamation	81 Acres (<1%)
🗉 🛅 US Department of Defense	420 Acres (<1%)
🗉 🛅 US Government	92 Acres (<1%)
🗉 🛅 Montana State Trust Lands	183,443 Acres (7%)
🗉 🚞 Montana Fish, Wildlife and Parks	Acres (<1%)
🗉 🛅 Montana Department of Transportation	913 Acres (<1%)
🗉 🛅 Local Government	946 Acres (<1%)
🗉 🚞 Reservation Boundaries	512,261 Acres (19%)
🗉 🚞 Private Conservation Lands	781 Acres (<1%)
E Conservation Easements	16,167 Acres (<1%)
Private Lands or Unknown Ownership	1,561,220 Acres (58%)

Citation for this report: Montana Land Management Summary - BLAINE County Natural Heritage Map Viewer. Montana Natural Heritage Program. Retrieved on May 28, 2013, from http://mtnhp.org/mapviewer/LandManagementReport.aspx?v=0&d=BLAINE Report generated 5/28/2013 2:38:10 PM



BROADWATER County - 792,837 Acres (0.84% of Montana)



🖃 🚞 Public Lands	290,927 Acres (37%)
🗉 🛅 US Forest Service	186,992 Acres (24%
🗉 🛅 US Bureau of Land Management	70, 165 Acres (9%)
🗉 🛅 US Bureau of Reclamation	8,563 Acres (1%)
🗉 🛅 Montana State Trust Lands	23,774 Acres (3%)
🗉 🛅 Montana Fish, Wildlife and Parks	187 Acres (<1%)
🗉 🛅 State of Montana	346 Acres (<1%)
🗉 🛅 Local Government	900 Acres (<1%)
E Conservation Easements	36,712 Acres (5%)
Private Lands or Unknown Ownership	501,910 Acres (63%)

Citation for this report:

Montana Land Management Summary - BROADWATER County

Natural Heritage Map Viewer. Montana Natural Heritage Program.

Retrieved on May 28, 2013, from http://mtnhp.org/mapviewer/LandManagementReport.aspx?v=0&d=BROADWATER


Report generated 5/28/2013 2:38:14 PM



Montana Land Management Summary

Report generated 5/28/2013 2:38:18 PM

CARBON County - 1,319,730 Acres (1.4% of Montana)



Land Management Summary

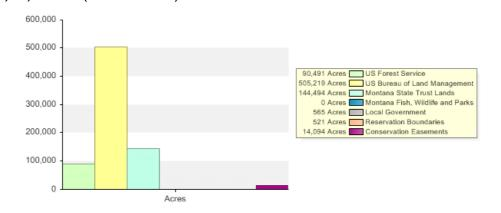
🖃 🗁 Public Lands	617,645 Acres (47%)
🗉 🛅 US Forest Service	326,440 Acres (25%)
🗉 🛅 US Bureau of Land Management	219,534 Acres (17%)
🗉 🛅 National Parks	27,461 Acres (2%)
🗉 🛅 US Fish and Wildlife Services	277 Acres (<1%)
🗉 🛅 US Government	1 Acres (<1%)
🗉 🛅 Montana State Trust Lands	40,528 Acres (3%)
🗉 🛅 Montana Fish, Wildlife and Parks	1,533 Acres (<1%)
🗉 🛅 Montana Department of Transportation	35 Acres (<1%)
🗉 🛅 Montana Department of Natural Resources Water Projects	889 Acres (<1%)
🗉 🛅 State of Montana	9 Acres (<1%)
🗉 🚞 Local Government	938 Acres (<1%)
🗉 🧰 Conservation Easements	23,641 Acres (2%)
Private Lands or Unknown Ownership	702,085 Acres (53%)

Citation for this report:

Montana Land Management Summary - CARBON County Natural Heritage Map Viewer. Montana Natural Heritage Program. Retrieved on May 28, 2013, from http://mtnhp.org/mapviewer/LandManagementReport.aspx?v=0&d=CARBON



CARTER County - 2,142,744 Acres (2.28% of Montana)



🖃 🚞 Public Lands	740,769 Acres (35%)
🗉 🛅 US Forest Service	90,491 Acres (4%)
🗉 🛅 US Bureau of Land Management	505,219 Acres (24%)
🗉 🛅 Montana State Trust Lands	144,494 Acres (7%)
표 🚞 Montana Fish, Wildlife and Parks	Acres (<1%)
🗉 🛅 Local Government	565 Acres (<1%)
E 🛅 Reservation Boundaries	521 Acres (<1%)
E Conservation Easements	14,094 Acres (<1%)
Private Lands or Unknown Ownership	1,401,454 Acres (65%)

Citation for this report:

Montana Land Management Summary - CARTER County

Natural Heritage Map Viewer. Montana Natural Heritage Program.

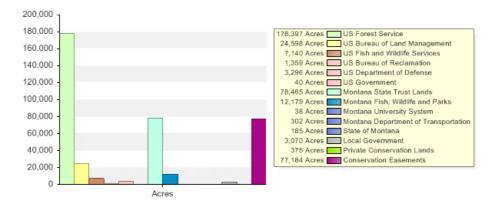
Retrieved on May 28, 2013, from http://mtnhp.org/mapviewer/LandManagementReport.aspx?v=0&d=CARTER

Report generated 5/28/2013 2:38:22 PM

Report generated 5/28/2013 2:38:28 PM



CASCADE County - 1,735,316 Acres (1.85% of Montana)



Land Management Summary

🗉 🗁 Public Lands	309,069 Acres (18%)
🗉 🛅 US Forest Service	178,397 Acres (10%)
🗉 🛅 US Bureau of Land Management	24,598 Acres (1%)
🗉 🛅 US Fish and Wildlife Services	7,140 Acres (<1%)
🗉 🛅 US Bureau of Reclamation	1,359 Acres (<1%)
🗉 🛅 US Department of Defense	3,296 Acres (<1%)
🗉 🛅 US Government	40 Acres (<1%)
🗉 🚞 Montana State Trust Lands	78,465 Acres (5%)
🗉 🚞 Montana Fish, Wildlife and Parks	12, 179 Acres (<1%)
🗉 🚞 Montana University System	38 Acres (<1%)
🗉 🚞 Montana Department of Transportation	302 Acres (<1%)
🗉 🛅 State of Nontana	185 Acres (<1%)
🗉 🛅 Local Government	3,070 Acres (<1%)
🗄 🧰 Private Conservation Lands	375 Acres (<1%)
E Conservation Easements	77,184 Acres (4%)
Private Lands or Unknown Ownership	1,425,872 Acres (82%)

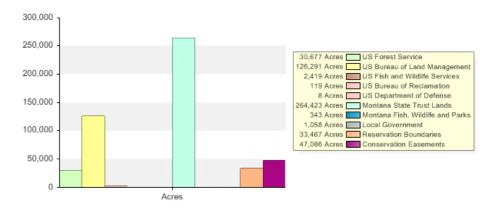
Citation for this report:

Montana Land Management Summary - CASCADE County Natural Heritage Map Viewer. Montana Natural Heritage Program.

Retrieved on May 28, 2013, from http://mtnhp.org/mapviewer/LandManagementReport.aspx?v=0&d=CASCADE



CHOUTEAU County - 2,557,889 Acres (2.72% of Montana)



Land Management Summary

🖃 🚞 Public Lands	425,338 Acres (17%)
🗉 🛅 US Forest Service	30,677 Acres (1%)
🗉 🛅 US Bureau of Land Management	126,291 Acres (5%)
🗉 🛅 US Fish and Wildlife Services	2,419 Acres (<1%)
🗉 🛅 US Bureau of Reclamation	119 Acres (<1%)
🗉 🛅 US Department of Defense	8 Acres (<1%)
🗉 🛅 Montana State Trust Lands	264,423 Acres (10%)
🗉 🚞 Montana Fish, Wildlife and Parks	343 Acres (<1%)
🗉 🛅 Local Government	1,058 Acres (<1%)
🗉 🚞 Reservation Boundaries	33,467 Acres (1%)
🗄 🚞 Conservation Easements	47,086 Acres (2%)
Private Lands or Unknown Ownership	2,099,084 Acres (82%)

Citation for this report:

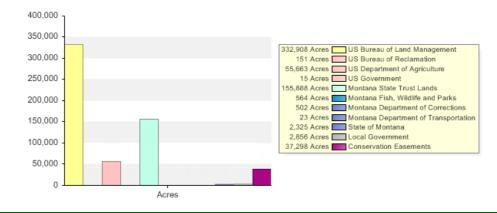
Montana Land Management Summary - CHOUTEAU County Natural Heritage Map Viewer. Montana Natural Heritage Program. Potria (d op May 28, 2013, from http://wtphp.arg/map.gov.or/l.apdManagementPop

Retrieved on May 28, 2013, from http://mtnhp.org/mapviewer/LandManagementReport.aspx?v=0&d=CHOUTEAU

Report generated 5/28/2013 2:38:33 PM



CUSTER County - 2,427,485 Acres (2.58% of Montana)



Land Management Summary

🖃 🚞 Public Lands	550,895 Acres (23%)
표 🛅 US Bureau of Land Management	332,908 Acres (14%)
US Bureau of Reclamation	151 Acres (<1%)
🗉 🛅 US Department of Agriculture	55,663 Acres (2%)
🗉 🛅 US Government	15 Acres (<1%)
🗉 🛅 Montana State Trust Lands	155,888 Acres (6%)
🗉 🛅 Montana Fish, Wildlife and Parks	564 Acres (<1%)
🗉 🛅 Montana Department of Corrections	502 Acres (<1%)
🗉 🛅 Montana Department of Transportation	23 Acres (<1%)
🗉 🚞 State of Montana	2,325 Acres (<1%)
🗉 🛅 Local Government	2,856 Acres (<1%)
🗉 🚞 Conservation Easements	37,298 Acres (2%)
Drivate Lands or Unknown Ownership	1 976 500 Acres (77%)

Private Lands or Unknown Ownership

1,876,590 Acres (77%)

Citation for this report:

Montana Land Management Summary - CUSTER County Natural Heritage Map Viewer. Montana Natural Heritage Program.

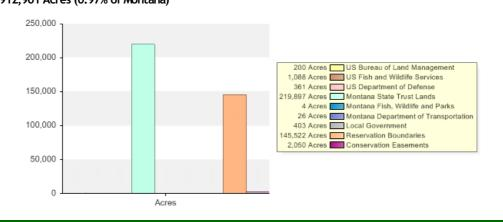
Retrieved on May 28, 2013, from http://mtnhp.org/mapviewer/LandManagementReport.aspx?v=0&d=CUSTER

Report generated 5/28/2013 2:38:37 PM

Report generated 5/28/2013 2:38:41 PM



DANIELS County - 912,901 Acres (0.97% of Montana)



Land Management Summ	nary
----------------------	------

🗆 🗁 Public Lands	221,979 Acres (24%)
🗉 🛅 US Bureau of Land Management	200 Acres (<1%)
🗉 🛅 US Fish and Wildlife Services	1,088 Acres (<1%)
🗉 🛅 US Department of Defense	361 Acres (<1%)
🗉 🛅 Montana State Trust Lands	219,897 Acres (24%)
🗉 🛅 Montana Fish, Wildlife and Parks	4 Acres (<1%)
🗉 🛅 Montana Department of Transportation	26 Acres (<1%)
🗉 🚞 Local Government	403 Acres (<1%)
🗉 🚞 Reservation Boundaries	145,522 Acres (16%)
🗉 🛅 Conservation Easements	2,050 Acres (<1%)
Private Lands or Unknown Ownership	545,400 Acres (60%)

Citation for this report:

Montana Land Management Summary - DANIELS County

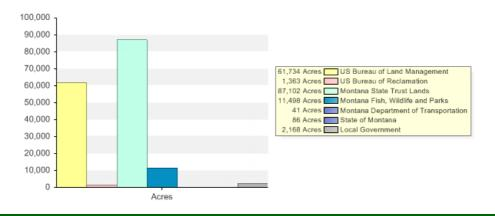
Natural Heritage Map Viewer. Montana Natural Heritage Program.

Retrieved on May 28, 2013, from http://mtnhp.org/mapviewer/LandWanagementReport.aspx?v=0&d=DANIELS

Report generated 5/28/2013 2:38:45 PM



DAWSON County - 1,525,096 Acres (1.62% of Montana)



🗁 Public Lands	163,992 Acres (11%
🗉 🛅 US Bureau of Land Management	61,734 Acres (4%
🗉 🛅 US Bureau of Reclamation	1,363 Acres (<1%
🗉 🛅 Montana State Trust Lands	87,102 Acres (6%
🗉 🛅 Montana Fish, Wildlife and Parks	11,498 Acres (<1%
표 🚞 Montana Department of Transportation	41 Acres (<1%
🗉 🛅 State of Montana	86 Acres (<1%
🗉 🛅 Local Government	2, 168 Acres (<1%
rivate Lands or Unknown Ownership	1,361,104 Acres (89%

Citation for this report:

Montana Land Management Summary - DAWSON County

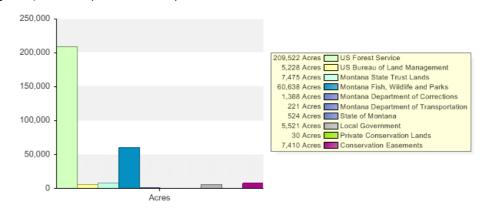
Natural Heritage Map Viewer. Montana Natural Heritage Program.

Retrieved on May 28, 2013, from http://mtnhp.org/mapviewer/LandManagementReport.aspx?v=0&d=DAWSON

Report generated 5/28/2013 2:38:50 PM



DEER LODGE County - 474,298 Acres (0.5% of Montana)



Land Management Summary

🖃 🚞 Public Lands	290,517 Acres (61%)
🗉 🛅 US Forest Service	209,522 Acres (44%)
🗉 🛅 US Bureau of Land Management	5,228 Acres (1%)
🗉 🛅 Montana State Trust Lands	7,475 Acres (2%)
🗉 🛅 Montana Fish, Wildlife and Parks	60,638 Acres (13%)
🗉 🛅 Montana Department of Corrections	1,388 Acres (<1%)
🗉 🛅 Montana Department of Transportation	221 Acres (<1%)
🗉 🛅 State of Montana	524 Acres (<1%)
🗉 🛅 Local Government	5,521 Acres (1%)
🗄 🚞 Private Conservation Lands	30 Acres (<1%)
E Conservation Easements	7,410 Acres (2%)
Private Lands or Unknown Ownership	183,751 Acres (39%)

Citation for this report:

Montana Land Management Summary - DEER LODGE County

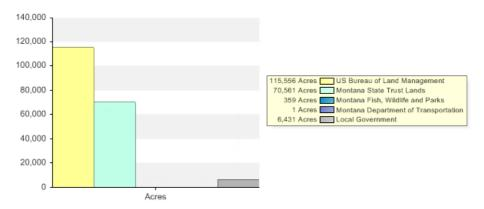
Natural Heritage Map Viewer. Montana Natural Heritage Program.

Retrieved on May 28, 2013, from http://mtnhp.org/mapviewer/LandManagementReport.aspx?v=0&d=DEER LODGE



Montana Land Management Summary

FALLON County - 1,038,643 Acres (1.1% of Montana)



🗉 🗁 Public Lands	192,908 Acres (19%)
🗉 🛅 US Bureau of Land Management	115,556 Acres (11%)
🗉 🛅 Montana State Trust Lands	70,561 Acres (7%)
🗉 🛅 Montana Fish, Wildlife and Parks	359 Acres (<1%)
🗉 🛅 Montana Department of Transportation	1 Acres (<1%)
🗉 🛅 Local Government	6,431 Acres (<1%)
Private Lands or Unknown Ownership	845,735 Acres (81%)

Citation for this report:

Montana Land Management Summary - FALLON County

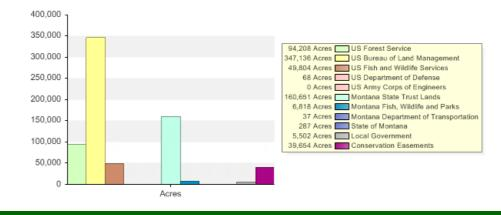
Natural Heritage Map Viewer. Montana Natural Heritage Program.

Retrieved on May 28, 2013, from http://mtnhp.org/mapviewer/LandManagementReport.aspx?v=0&d=FALLON

Report generated 5/28/2013 2:39:38 PM



FERGUS County - 2,784,010 Acres (2.96% of Montana)



Land Management Summary

🗉 🚞 Public Lands	664,511 Acres (24%)
🗉 🛅 US Forest Service	94,208 Acres (3%)
🗉 🛅 US Bureau of Land Management	347,136 Acres (12%)
🗉 🛅 US Fish and Wildlife Services	49,804 Acres (2%)
🗉 🛅 US Department of Defense	68 Acres (<1%)
US Army Corps of Engineers	Acres (<1%)
표 🚞 Montana State Trust Lands	160,651 Acres (6%)
🗉 🛅 Montana Fish, Wildlife and Parks	6,818 Acres (<1%)
🗉 🛅 Montana Department of Transportation	37 Acres (<1%)
🗉 🛅 State of Montana	287 Acres (<1%)
🗉 🛅 Local Government	5,502 Acres (<1%)
🗉 🚞 Conservation Easements	39,654 Acres (1%)
	2 4 4 2 4 2 2 4 2 4 2 4 2 4 2 4 2 4 2 4

Private Lands or Unknown Ownership

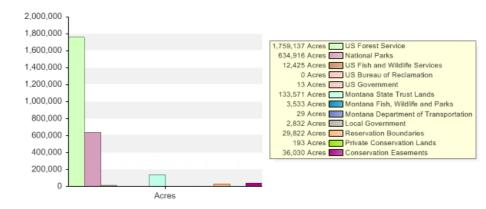
2,119,499 Acres (76%)

Citation for this report:

Montana Land Management Summary - FERGUS County Natural Heritage Map Viewer. Montana Natural Heritage Program. Retrieved on May 28, 2013, from http://mtnhp.org/mapviewer/LandManagementReport.aspx?v=0&d=FERGUS Report generated 5/28/2013 2:39:43 PM



FLATHEAD County - 3,363,842 Acres (3.58% of Montana)



Land Management Summary

🗉 🗁 Public Lands	2,546,456 Acres (76%)
	1,759,137 Acres (52%)
Actional Parks	634,916 Acres (19%)
■ □ US Fish and Wildlife Services	12,425 Acres (<1%)
■	Acres (<1%)
🗉 🛅 US Government	13 Acres (<1%)
🗉 🛅 Montana State Trust Lands	133,571 Acres (4%)
🗉 🛅 Montana Fish, Wildlife and Parks	3,533 Acres (<1%)
🗉 🛅 Montana Department of Transportation	29 Acres (<1%)
🗉 🚞 Local Government	2,832 Acres (<1%)
🗉 🚞 Reservation Boundaries	29,822 Acres (<1%)
🗉 🚞 Private Conservation Lands	193 Acres (<1%)
🗉 🚞 Conservation Easements	36,030 Acres (1%)
Private Lands or Unknown Ownership	787,371 Acres (23%)

Citation for this report:

Montana Land Management Summary - FLATHEAD County

Natural Heritage Map Viewer. Montana Natural Heritage Program.


Retrieved on May 28, 2013, from http://mtnhp.org/mapviewer/LandWanagementReport.aspx?v=0&d=FLATHEAD

Report generated 5/28/2013 2:39:46 PM

Report generated 5/28/2013 2:39:51 PM



GALLATIN County - 1,620,765 Acres (1.72% of Montana)



Land Management Summary

🗉 🚞 Public Lands	793,632 Acres (49%)
🗉 🛅 US Forest Service	652,045 Acres (40%)
🗉 🛅 US Bureau of Land Management	7,181 Acres (<1%)
🗉 🚞 National Parks	64,613 Acres (4%)
🗉 🛅 US Fish and Wildlife Services	174 Acres (<1%)
🗉 🛅 US Government	86 Acres (<1%)
🗉 🛅 Montana State Trust Lands	49,844 Acres (3%)
🗉 🛅 Montana Fish, Wildlife and Parks	11,432 Acres (<1%)
🗉 🛅 Montana University System	2,344 Acres (<1%)
🗉 🛅 Montana Department of Transportation	213 Acres (<1%)
🗉 🛅 Montana Department of Natural Resources Water Projects	73 Acres (<1%)
🗉 🛅 State of Montana	147 Acres (<1%)
🗉 🚞 Local Government	5,480 Acres (<1%)
🗉 🗀 Private Conservation Lands	81 Acres (<1%)
🗉 🗀 Conservation Easements	120,400 Acres (7%)
Private Lands or Unknown Ownership	827,052 Acres (51%)

Citation for this report:

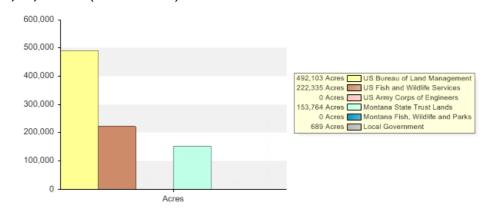
Montana Land Management Summary - GALLATIN County Natural Heritage Map Viewer. Montana Natural Heritage Program.

Retrieved on May 28, 2013, from http://mtnhp.org/mapviewer/LandWanagementReport.aspx?v=0&d=GALLATIN



Montana Land Management Summary

GARFIELD County - 3,102,114 Acres (3.3% of Montana)



🗁 Public Lands	868,891 Acres (28%)
🗉 🛅 US Bureau of Land Management	492, 103 Acres (16%)
🗉 🛅 US Fish and Wildlife Services	222,335 Acres (7%)
🗉 🛅 US Army Corps of Engineers	Acres (<1%)
🗉 🛅 Montana State Trust Lands	153,764 Acres (5%)
🗉 🛅 Montana Fish, Wildlife and Parks	Acres (<1%)
🗉 🛅 Local Government	689 Acres (<1%)
rivate Lands or Unknown Ownership	2,233,223 Acres (72%)

Citation for this report:

Montana Land Management Summary - GARFIELD County

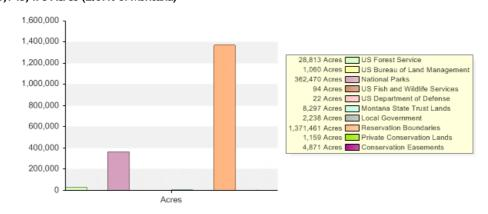
Natural Heritage Map Viewer. Montana Natural Heritage Program.

Retrieved on May 28, 2013, from http://mtnhp.org/mapviewer/LandWanagementReport.aspx?v=0&d=GARFIELD

Report generated 5/28/2013 2:39:56 PM



GLACIER County - 1,943,478 Acres (2.07% of Montana)



Land Management Summary

🖃 🚞 Public Lands	402,994 Acres (21%)
🗉 🛅 US Forest Service	28,813 Acres (1%)
🗉 🛅 US Bureau of Land Management	1,060 Acres (<1%)
🗉 🚞 National Parks	362,470 Acres (19%)
🗉 🛅 US Fish and Wildlife Services	94 Acres (<1%)
🗉 🛅 US Department of Defense	22 Acres (<1%)
🗉 🚞 Montana State Trust Lands	8,297 Acres (<1%)
🗄 🚞 Local Government	2,238 Acres (<1%)
🗄 🚞 Reservation Boundaries	1,371,461 Acres (71%)
🗉 🚞 Private Conservation Lands	1,159 Acres (<1%)
E Conservation Easements	4,871 Acres (<1%)
Private Lands or Unknown Ownership	167,864 Acres (9%)

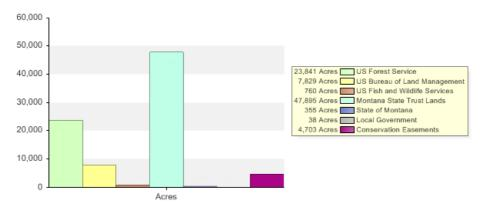
Citation for this report:

Montana Land Management Summary - GLACIER County Natural Heritage Map Viewer. Montana Natural Heritage Program. Retrieved on May 28, 2013, from http://mtnhp.org/mapviewer/LandManagementReport.aspx?v=0&d=GLACIER Report generated 5/28/2013 2:40:01 PM

Report generated 5/28/2013 2:40:06 PM



GOLDEN VALLEY County - 752,824 Acres (0.8% of Montana)



rivate Lands or Unknown Ownership	672,106 Acres (89%
Conservation Easements	4,703 Acres (<1%)
🗉 🛅 Local Government	38 Acres (<1%)
🗉 🚞 State of Montana	355 Acres (<1%)
🗉 🛅 Montana State Trust Lands	47,895 Acres (6%)
🗉 🛅 US Fish and Wildlife Services	760 Acres (<1%)
🗉 🛅 US Bureau of Land Management	7,829 Acres (1%)
🗉 🛅 US Forest Service	23,841 Acres (3%)
🛛 🗀 Public Lands	80,718 Acres (11%)

Citation for this report:

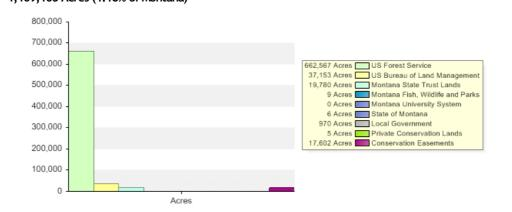
Montana Land Management Summary - GOLDEN VALLEY County

Natural Heritage Map Viewer. Montana Natural Heritage Program.

Retrieved on May 28, 2013, from http://mtnhp.org/mapviewer/LandManagementReport.aspx?v=0&d=GOLDEN VALLEY



GRANITE County - 1,109,103 Acres (1.18% of Montana)



Land Management Summary	
🗉 🚞 Public Lands	720,485 Acres (65%)
🗉 🛅 US Forest Service	662,567 Acres (60%)
🗉 🛅 US Bureau of Land Management	37,153 Acres (3%)
🗉 🛅 Montana State Trust Lands	19,780 Acres (2%)
🗉 🛅 Montana Fish, Wildlife and Parks	9 Acres (<1%)
🗉 🛅 Montana University System	Acres (<1%)
🗉 🚞 State of Montana	6 Acres (<1%)
🗉 🛅 Local Government	970 Acres (<1%)
🗄 🚞 Private Conservation Lands	5 Acres (<1%)
🗄 🧰 Conservation Easements	17,602 Acres (2%)
Private Lands or Unknown Ownership	388,613 Acres (35%)

Citation for this report:

Montana Land Management Summary - GRANITE County

Natural Heritage Map Viewer. Montana Natural Heritage Program.

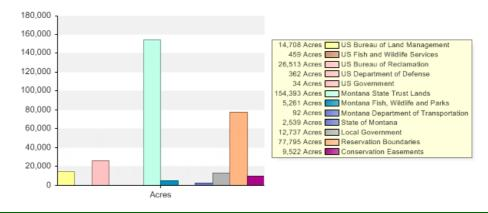
Retrieved on May 28, 2013, from http://mtnhp.org/mapviewer/LandManagementReport.aspx?v=0&d=GRANITE

Report generated 5/28/2013 2:40:11 PM

Report generated 5/28/2013 2:40:17 PM



HILL County - 1,866,084 Acres (1.98% of Montana)



Land Management Summary

🗆 🗁 Public Lands	217,098 Acres (12%)
🗉 🛅 US Bureau of Land Management	14,708 Acres (<1%)
🗉 🛅 US Fish and Wildlife Services	459 Acres (<1%)
🗉 🛅 US Bureau of Reclamation	26,513 Acres (1%)
🗉 🛅 US Department of Defense	362 Acres (<1%)
🗉 🛅 US Government	34 Acres (<1%)
🗉 🛅 Montana State Trust Lands	154,393 Acres (8%)
🗉 🛅 Montana Fish, Wildlife and Parks	5,261 Acres (<1%)
🗉 🛅 Montana Department of Transportation	92 Acres (<1%)
🗉 🛅 State of Nontana	2,539 Acres (<1%)
🗉 🛅 Local Government	12,737 Acres (<1%)
🗄 🚞 Reservation Boundaries	77,795 Acres (4%)
E Conservation Easements	9,522 Acres (<1%)
Private Lands or Unknown Ownership	1,571,191 Acres (84%)

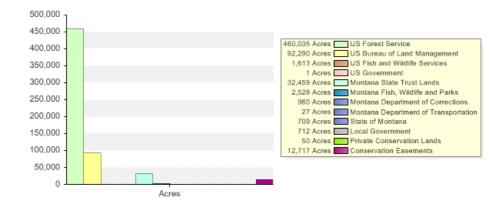
Citation for this report:

Montana Land Management Summary - HILL County Natural Heritage Map Viewer. Montana Natural Heritage Program. Retrieved on May 28, 2013, from http://mtnhp.org/mapviewer/LandManagementReport.aspx?v=0&d=HILL

Report generated 5/28/2013 2:40:22 PM



JEFFERSON County - 1,061,576 Acres (1.13% of Montana)



Land Management Summary

= 🗁 Public Lands	591,334 Acres (56%)
🗉 🛅 US Forest Service	460,035 Acres (43%)
🗉 🛅 US Bureau of Land Management	92,290 Acres (9%)
🗉 🛅 US Fish and Wildlife Services	1,613 Acres (<1%)
🗉 🛅 US Government	1 Acres (<1%)
🗉 🛅 Montana State Trust Lands	32,459 Acres (3%)
🗉 🛅 Montana Fish, Wildlife and Parks	2,528 Acres (<1%)
🗉 🛅 Montana Department of Corrections	960 Acres (<1%)
🗉 🛅 Montana Department of Transportation	27 Acres (<1%)
🗉 🛅 State of Montana	709 Acres (<1%)
🗉 🛅 Local Government	712 Acres (<1%)
🗉 🚞 Private Conservation Lands	50 Acres (<1%)
🗉 🚞 Conservation Easements	12,717 Acres (1%)
Private Lands or Unknown Ownership	470, 192 Acres (44%)

Citation for this report:

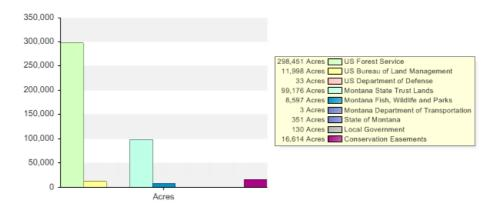
Montana Land Management Summary - JEFFERSON County Natural Heritage Map Viewer. Montana Natural Heritage Program. Retrieved on May 28, 2013, from http://mtnhp.org/mapviewer/LandManagementReport.aspx?v=0&d=JEFFERSON

Report generated 5/28/2013 2:40:27 PM



Montana Land Management Summary

JUDITH BASIN County - 1,197,156 Acres (1.27% of Montana)



Land Management Summary

🖃 🚞 Public Lands	418,739 Acres (35%)
🗉 🛅 US Forest Service	298,451 Acres (25%)
🗉 🛅 US Bureau of Land Management.	11,998 Acres (1%)
🗉 🛅 US Department of Defense	33 Acres (<1%)
🗉 🛅 Montana State Trust Lands	99, 176 Acres (8%)
🗉 🛅 Montana Fish, Wildlife and Parks	8,597 Acres (<1%)
🗉 🛅 Montana Department of Transportation	3 Acres (<1%)
🗉 🛅 State of Montana	351 Acres (<1%)
🗉 🛅 Local Government	130 Acres (<1%)
🗉 🚞 Conservation Easements	16,614 Acres (1%)
Private Lands or Unknown Ownership	778,417 Acres (65%)

Citation for this report:

Montana Land Management Summary - JUDITH BASIN County

Natural Heritage Map Viewer. Montana Natural Heritage Program.

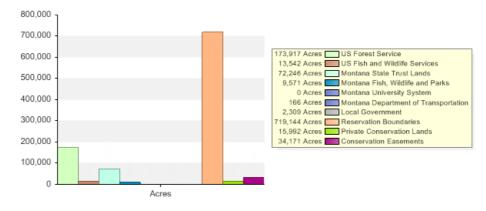
Retrieved on May 28, 2013, from http://mtnhp.org/mapviewer/LandManagementReport.aspx?v=0&d=JUDITH BASIN



Montana Land Management Summary

Report generated 5/28/2013 2:41:03 PM





Land Management Summary

🗉 🚞 Public Lands	271,751 Acres (26%)
🗉 🛅 US Forest Service	173,917 Acres (16%)
🖽 🛅 US Fish and Wildlife Services	13,542 Acres (1%)
🖽 🛅 Montana State Trust Lands	72,246 Acres (7%)
🖽 🛅 Montana Fish, Wildlife and Parks	9,571 Acres (<1%)
🗉 🛅 Montana University System	Acres (<1%)
🗉 🛅 Montana Department of Transportation	166 Acres (<1%)
🗉 🚞 Local Government	2,309 Acres (<1%)
🗄 🚞 Reservation Boundaries	719, 144 Acres (68%)
🗄 🚞 Private Conservation Lands	15,992 Acres (2%)
🗄 🛅 Conservation Easements	34,171 Acres (3%)
Private Lands or Unknown Ownership	51,395 Acres (5%)

Citation for this report:

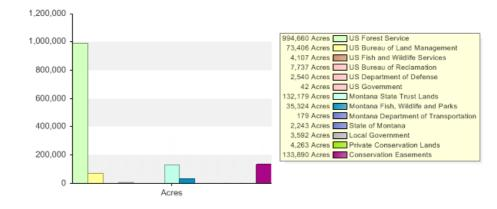
Montana Land Management Summary - LAKE County

Natural Heritage Map Viewer. Montana Natural Heritage Program.

Retrieved on May 28, 2013, from http://mtnhp.org/mapviewer/LandManagementReport.aspx?v=0&d=LAKE



LEWIS & CLARK County - Acres (0% of Montana)



Land Management Summary

🖃 🚞 Public Lands	1,256,009 Acres (<1%)
🗉 🛅 US Forest Service	994,660 Acres (<1%)
🗉 🛅 US Bureau of Land Management	73,406 Acres (<1%)
🗉 🛅 US Fish and Wildlife Services	4, 107 Acres (<1%)
🗉 🛅 US Bureau of Reclamation	7,737 Acres (<1%)
🗉 🛅 US Department of Defense	2,540 Acres (<1%)
🗉 🛅 US Government	42 Acres (<1%)
🗉 🛅 Montana State Trust Lands	132, 179 Acres (<1%)
🗉 🚞 Montana Fish, Wildlife and Parks	35,324 Acres (<1%)
🗉 🛅 Montana Department of Transportation	179 Acres (<1%)
🗉 🛅 State of Montana	2,243 Acres (<1%)
🗉 🛅 Local Government	3,592 Acres (<1%)
🗉 🚞 Private Conservation Lands	4,263 Acres (<1%)
🗉 🚞 Conservation Easements	133,890 Acres (<1%)
Private Lands or Unknown Ownership	-1,260,272 Acres (0%)

Citation for this report:

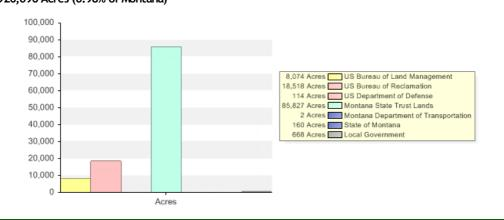
Montana Land Management Summary - LEWIS & CLARK County Natural Heritage Map Viewer. Montana Natural Heritage Program. Retrieved on May 28, 2013, from http://mtnhp.org/mapviewer/LandManagementReport.aspx?v=0&d=LEWIS & CLARK

Report generated 5/28/2013 2:41:07 PM

Report generated 5/28/2013 2:41:11 PM



LIBERTY County - 926,096 Acres (0.98% of Montana)



🗁 Public Lands	113,363 Acres (12%)
표 🛅 US Bureau of Land Management	8,074 Acres (<1%)
🗉 🛅 US Bureau of Reclamation	18,518 Acres (2%)
🗉 🛅 US Department of Defense	114 Acres (<1%)
🗉 🛅 Montana State Trust Lands	85,827 Acres (9%)
🗉 🛅 Montana Department of Transportation	2 Acres (<1%)
🗉 🛅 State of Montana	160 Acres (<1%)
🗉 🚞 Local Government	668 Acres (<1%)
ivate Lands or Unknown Ownership	812,733 Acres (88%)

Citation for this report:

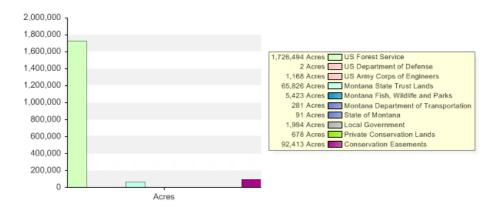
Montana Land Management Summary - LIBERTY County

Natural Heritage Map Viewer. Montana Natural Heritage Program.

Retrieved on May 28, 2013, from http://mtnhp.org/mapviewer/LandWanagementReport.aspx?v=0&d=LIBERTY



LINCOLN County - 2,351,827 Acres (2.5% of Montana)



Land Management Summary

🗆 🗁 Public Lands	1,801,279 Acres (77%)
🗉 🛅 US Forest Service	1,726,494 Acres (73%)
🗉 🛅 US Department of Defense	2 Acres (<1%)
🗉 🛅 US Army Corps of Engineers	1,168 Acres (<1%)
🗉 🚞 Montana State Trust Lands	65,826 Acres (3%)
🗉 🚞 Montana Fish, Wildlife and Parks	5,423 Acres (<1%)
🗉 🛅 Montana Department of Transportation	281 Acres (<1%)
🗉 🚞 State of Montana	91 Acres (<1%)
🗉 🛅 Local Government	1,994 Acres (<1%)
🗄 🚞 Private Conservation Lands	678 Acres (<1%)
🗄 🧰 Conservation Easements	92,413 Acres (4%)
Private Lands or Unknown Ownership	549,870 Acres (23%)

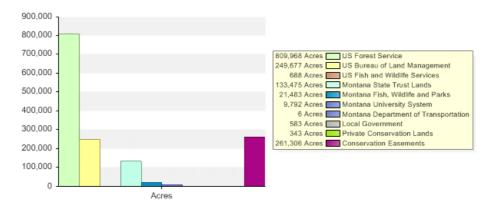
Citation for this report:

Montana Land Management Summary - LINCOLN County Natural Heritage Map Viewer. Montana Natural Heritage Program. Retrieved on May 28, 2013, from http://mtnhp.org/mapviewer/LandManagementReport.aspx?v=0&d=LINCOLN Report generated 5/28/2013 2:41:14 PM



Montana Land Management Summary

MADISON County - 2,305,659 Acres (2.45% of Montana)



Land Management Summary

🗆 🗁 Public Lands	1,225,672 Acres (53%)
🗉 🛅 US Forest Service	809,968 Acres (35%)
🗉 🛅 US Bureau of Land Management	249,677 Acres (11%)
🗉 🛅 US Fish and Wildlife Services	688 Acres (<1%)
🗉 🛅 Montana State Trust Lands	133,475 Acres (6%)
🗉 🛅 Montana Fish, Wildlife and Parks	21,483 Acres (<1%)
🗉 🛅 Montana University System	9,792 Acres (<1%)
🗉 🛅 Montana Department of Transportation	6 Acres (<1%)
🗉 🛅 Local Government	583 Acres (<1%)
🗉 🚞 Private Conservation Lands	343 Acres (<1%)
Conservation Easements	261,306 Acres (11%)
Private Lands or Unknown Ownership	1,079,644 Acres (47%)

Citation for this report:

Montana Land Management Summary - MADISON County

Natural Heritage Map Viewer. Montana Natural Heritage Program.

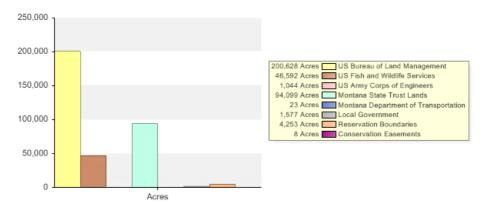
Retrieved on May 28, 2013, from http://mtnhp.org/mapviewer/LandWanagementReport.aspx?v=0&d=MADISON

Report generated 5/28/2013 2:41:18 PM



Montana Land Management Summary

MCCONE County - 1,716,828 Acres (1.83% of Montana)



= 🚞 Public Lands	343,963 Acres (20%)
🗉 🛅 US Bureau of Land Management	200,628 Acres (12%)
🗉 🛅 US Fish and Wildlife Services	46,592 Acres (3%)
🗉 🛅 US Army Corps of Engineers	1,044 Acres (<1%)
🗉 🛅 Montana State Trust Lands	94,099 Acres (5%)
표 🛅 Montana Department of Transportation	23 Acres (<1%)
🗉 🛅 Local Government	1,577 Acres (<1%)
E 🗎 Reservation Boundaries	4,253 Acres (<1%)
E Conservation Easements	8 Acres (<1%)
Private Lands or Unknown Ownership	1,368,612 Acres (80%)

Citation for this report:

Montana Land Management Summary - MCCONE County

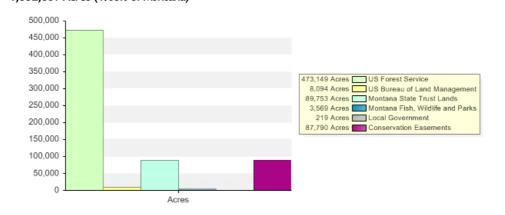
Natural Heritage Map Viewer. Montana Natural Heritage Program.

Retrieved on May 28, 2013, from http://mtnhp.org/mapviewer/LandManagementReport.aspx?v=0&d=MCCONE

Report generated 5/28/2013 2:41:22 PM



MEAGHER County - 1,532,539 Acres (1.63% of Montana)




Land Management Summary	
🖃 🚞 Public Lands	574,784 Acres (38%)
🗉 🛅 US Forest Service	473, 149 Acres (31%)
🗉 🛅 US Bureau of Land Management	8,094 Acres (<1%)
🗉 🛅 Montana State Trust Lands	89,753 Acres (6%)
🗉 🛅 Montana Fish, Wildlife and Parks	3,569 Acres (<1%)
🗉 🛅 Local Government	219 Acres (<1%)
E Conservation Easements	87,790 Acres (6%)
Private Lands or Unknown Ownership	957,755 Acres (62%)
Citation for this report:	

Montana Land Management Summary - MEAGHER County Natural Heritage Map Viewer. Montana Natural Heritage Program. Retrieved on May 28, 2013, from http://mtnhp.org/mapviewer/LandManagementReport.aspx?v=0&d=MEAGHER Report generated 5/28/2013 2:41:26 PM



Montana Land Management Summary

MINERAL County - 782,876 Acres (0.83% of Montana)



🗉 🗁 Public Lands	708, 196 Acres (90%
LS Forest Service	638,888 Acres (82%
Montana State Trust Lands	
	26,962 Acres (3%
🗉 🛅 Montana Fish, Wildlife and Parks	41,328 Acres (5%
🗉 🛅 Montana Department of Transportation	283 Acres (<1%
🗉 🛅 State of Montana	345 Acres (<1%
🗉 🛅 Local Government	390 Acres (<1%
E 🚞 Private Conservation Lands	224 Acres (<1%)
E 🗀 Conservation Easements	140 Acres (<1%)
rivate Lands or Unknown Ownership	74,456 Acres (10%)

Citation for this report:

Montana Land Management Summary - MINERAL County

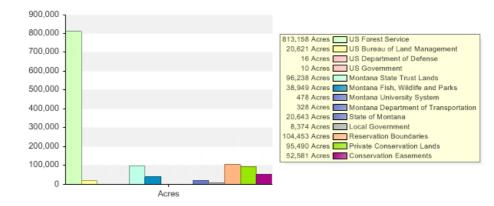
Natural Heritage Map Viewer. Montana Natural Heritage Program.

Retrieved on May 28, 2013, from http://mtnhp.org/mapviewer/LandManagementReport.aspx?v=0&d=MINERAL

Report generated 5/28/2013 2:41:29 PM



MISSOULA County - 1,675,605 Acres (1.78% of Montana)



Land Management Summary

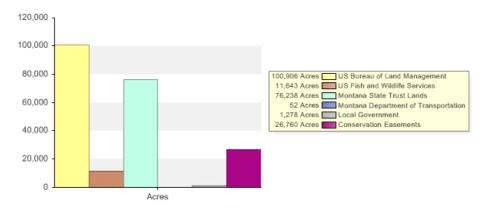
🖃 🚞 Public Lands	998,815 Acres (60%)
🗉 🛅 US Forest Service	813, 158 Acres (49%)
🗉 🛅 US Bureau of Land Management	20,621 Acres (1%)
🗉 🛅 US Department of Defense	16 Acres (<1%)
🗉 🛅 US Government	10 Acres (<1%)
🗉 🛅 Montana State Trust Lands	96,238 Acres (6%)
표 🚞 Montana Fish, Wildlife and Parks	38,949 Acres (2%)
🗉 🛅 Montana University System	478 Acres (<1%)
Montana Department of Transportation	328 Acres (<1%)
🗉 🛅 State of Montana	20,643 Acres (1%)
🗉 🛅 Local Government	8,374 Acres (<1%)
🗄 🚞 Reservation Boundaries	104,453 Acres (6%)
🗉 🚞 Private Conservation Lands	95,490 Acres (6%)
🗉 🚞 Conservation Easements	52,581 Acres (3%)
Private Lands or Unknown Ownership	476,847 Acres (28%)

Citation for this report: Montana Land Management Summary - MISSOULA County Natural Heritage Map Viewer. Montana Natural Heritage Program. Retrieved on May 28, 2013, from http://mtnhp.org/mapviewer/LandManagementReport.aspx?v=0&d=MISSOULA Report generated 5/28/2013 2:41:34 PM

Report generated 5/28/2013 2:41:38 PM



MUSSELSHELL County - 1,197,273 Acres (1.27% of Montana)



Land Management Summary	
🖃 🚞 Public Lands	190,117 Acres (16%)
🗉 🛅 US Bureau of Land Management	100,906 Acres (8%)
🗉 🛅 US Fish and Wildlife Services	11,643 Acres (<1%)
🗉 🚞 Montana State Trust Lands	76,238 Acres (6%)
🗉 🛅 Montana Department of Transportation	52 Acres (<1%)
🗉 🛅 Local Government	1,278 Acres (<1%)
E Conservation Easements	26,760 Acres (2%)
Private Lands or Unknown Ownership	1,007,156 Acres (84%)

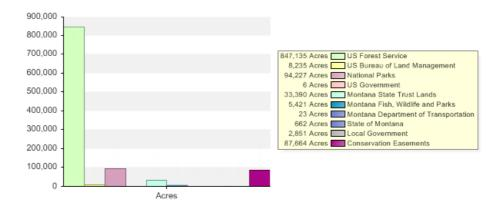
Montana Land Management Summary - MUSSELSHELL County

Natural Heritage Map Viewer. Montana Natural Heritage Program.

Retrieved on May 28, 2013, from http://mtnhp.org/mapviewer/LandManagementReport.aspx?v=0&d=MUSSELSHELL



PARK County - 1,706,546 Acres (1.81% of Montana)



Land Management Summary

🗉 🚞 Public Lands	991,950 Acres (58%)
🗉 🛅 US Forest Service	847,135 Acres (50%)
🗉 🛅 US Bureau of Land Management	8,235 Acres (<1%)
🗉 🛅 National Parks	94,227 Acres (6%)
🗉 🛅 US Government	6 Acres (<1%)
🗉 🛅 Montana State Trust Lands	33,390 Acres (2%)
🗉 🛅 Montana Fish, Wildlife and Parks	5,421 Acres (<1%)
🗉 🛅 Montana Department of Transportation	23 Acres (<1%)
🗉 🛅 State of Montana	662 Acres (<1%)
🗉 🚞 Local Government	2,851 Acres (<1%)
E Conservation Easements	87,664 Acres (5%)
Private Lands or Unknown Ownership	714,596 Acres (42%)

Citation for this report:

Montana Land Management Summary - PARK County

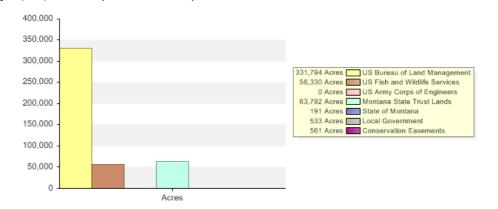
Natural Heritage Map Viewer. Montana Natural Heritage Program.

Retrieved on May 28, 2013, from http://mtnhp.org/mapviewer/LandManagementReport.aspx?v=0&d=PARK

Report generated 5/28/2013 2:42:08 PM



PETROLEUM County - 1,071,261 Acres (1.14% of Montana)



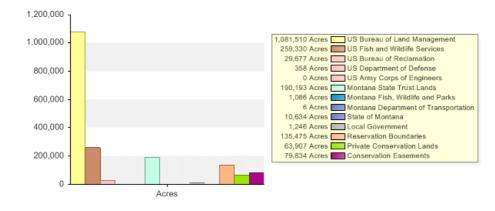
Private Lands or Unknown Ownership	618,621 Acres (58%
E Conservation Easements	561 Acres (<1%
🗉 🛅 Local Government	533 Acres (<1%
🗉 🛅 State of Montana	191 Acres (<1%
🗉 🛅 Montana State Trust Lands	63,792 Acres (6%
🗉 🛅 US Army Corps of Engineers	Acres (<1%
🗉 🛅 US Fish and Wildlife Services	56,330 Acres (5%
🗉 🛅 US Bureau of Land Management	331,794 Acres (31%
🗉 🚞 Public Lands	452,640 Acres (42%

Montana Land Management Summary - PETROLEUM County Natural Heritage Map Viewer. Montana Natural Heritage Program. Retrieved on May 28, 2013, from http://mtnhp.org/mapviewer/LandManagementReport.aspx?v=0&d=PETROLEUM

Report generated 5/28/2013 2:42:12 PM



PHILLIPS County - 3,335,437 Acres (3.55% of Montana)



Land Management Summary

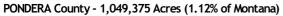
🖃 🚞 Public Lands	1,574,040 Acres (47%)
🗉 🛅 US Bureau of Land Management	1,081,510 Acres (32%)
🗉 🛅 US Fish and Wildlife Services	259,330 Acres (8%)
🗉 🛅 US Bureau of Reclamation	29,677 Acres (<1%)
🗉 🛅 US Department of Defense	358 Acres (<1%)
🗉 🛅 US Army Corps of Engineers	Acres (<1%)
🗉 🛅 Montana State Trust Lands	190, 193 Acres (6%)
🗉 🛅 Montana Fish, Wildlife and Parks	1,086 Acres (<1%)
🗉 🛅 Montana Department of Transportation	6 Acres (<1%)
🗉 🛅 State of Montana	10,634 Acres (<1%)
🗉 🚞 Local Government	1,246 Acres (<1%)
🗉 🚞 Reservation Boundaries	135,475 Acres (4%)
🗉 🚞 Private Conservation Lands	63,907 Acres (2%)
E Conservation Easements	79,834 Acres (2%)
Private Lands or Unknown Ownership	1,562,015 Acres (47%)

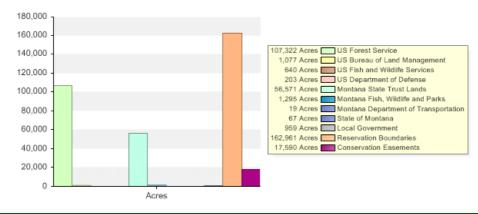
Citation for this report: Montana Land Management Summary - PHILLIPS County Natural Heritage Map Viewer. Montana Natural Heritage Program. Retrieved on May 28, 2013, from http://mtnhp.org/mapviewer/LandManagementReport.aspx?v=0&d=PHILLIPS Report generated 5/28/2013 2:42:16 PM



Montana Land Management Summary

Report generated 5/28/2013 2:42:21 PM





Land Management Summary

🗉 🗀 Public Lands	168,153 Acres (16%)
🗉 🛅 US Forest Service	107,322 Acres (10%)
🗉 🛅 US Bureau of Land Management	1,077 Acres (<1%)
🗉 🛅 US Fish and Wildlife Services	640 Acres (<1%)
🗉 🛅 US Department of Defense	203 Acres (<1%)
🗉 🛅 Montana State Trust Lands	56,571 Acres (5%)
🗉 🛅 Montana Fish, Wildlife and Parks	1,295 Acres (<1%)
🗉 🛅 Montana Department of Transportation	19 Acres (<1%)
🗉 🛅 State of Montana	67 Acres (<1%)
🗉 🛅 Local Government	959 Acres (<1%)
🗉 🚞 Reservation Boundaries	162,961 Acres (16%)
E Conservation Easements	17,590 Acres (2%)
Private Lands or Unknown Ownership	718,261 Acres (68%)

Citation for this report:

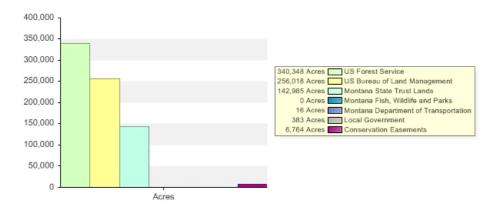
Montana Land Management Summary - PONDERA County

Natural Heritage Map Viewer. Montana Natural Heritage Program.

Retrieved on May 28, 2013, from http://mtnhp.org/mapviewer/LandManagementReport.aspx?v=0&d=PONDERA



POWDER RIVER County - 2,110,501 Acres (2.24% of Montana)



Private Lands or Unknown Ownership	1,370,751 Acres (65%
Conservation Easements	6,764 Acres (<1%
🗉 🛅 Local Government	383 Acres (<1%
표 🚞 Montana Department of Transportation	16 Acres (<1%
🖽 🚞 Montana Fish, Wildlife and Parks	Acres (<1%
🗉 🛅 Montana State Trust Lands	142,985 Acres (7%
🗉 🛅 US Bureau of Land Management	256,018 Acres (12%
🗉 🚞 US Forest Service	340,348 Acres (16%
🖃 🚞 Public Lands	739,750 Acres (35%

Citation for this report:

Montana Land Management Summary - POWDER RIVER County

Natural Heritage Map Viewer. Montana Natural Heritage Program.

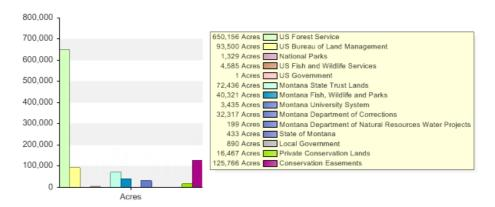
Retrieved on May 28, 2013, from http://mtnhp.org/mapviewer/LandWanagementReport.aspx?v=0&d=POWDER RIVER

Report generated 5/28/2013 2:42:24 PM

Report generated 5/28/2013 2:42:28 PM



POWELL County - 1,492,819 Acres (1.59% of Montana)



Land Management Summary

🖃 🚞 Public Lands	899,602 Acres (60%)
🗉 🛅 US Forest Service	650, 156 Acres (44%)
🗉 🛅 US Bureau of Land Management	93,500 Acres (6%)
🗉 🛅 National Parks	1,329 Acres (<1%)
🗉 🛅 US Fish and Wildlife Services	4,585 Acres (<1%)
🗉 🛅 US Government	1 Acres (<1%)
🗉 🛅 Montana State Trust Lands	72,436 Acres (5%)
🗉 🛅 Montana Fish, Wildlife and Parks	40,321 Acres (3%)
🗉 🛅 Montana University System	3,435 Acres (<1%)
🗉 🛅 Montana Department of Corrections	32,317 Acres (2%)
🗉 🛅 Montana Department of Natural Resources Water Projects	199 Acres (<1%)
🗉 🛅 State of Montana	433 Acres (<1%)
🗉 🚞 Local Government	890 Acres (<1%)
🗉 🚞 Private Conservation Lands	16,467 Acres (1%)
🗉 🚞 Conservation Easements	125,766 Acres (8%)
Private Lands or Unknown Ownership	576,750 Acres (39%)

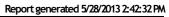
Citation for this report:

Montana Land Management Summary - POWELL County

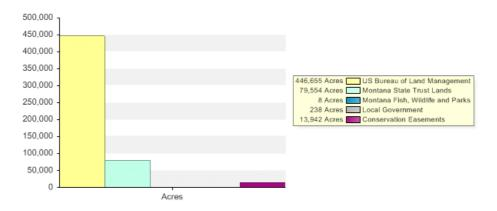
Natural Heritage Map Viewer. Montana Natural Heritage Program.

Retrieved on May 28, 2013, from http://mtnhp.org/mapviewer/LandWanagementReport.aspx?v=0&d=POWELL





PRAIRIE County - 1,115,146 Acres (1.19% of Montana)



Land Management Summary	
🗆 🚞 Public Lands	526,455 Acres (47%)
🗉 🛅 US Bureau of Land Management	446,655 Acres (40%)
🗉 🛅 Montana State Trust Lands	79,554 Acres (7%)
🗉 🛅 Montana Fish, Wildlife and Parks	8 Acres (<1%)
🗉 🛅 Local Government	238 Acres (<1%)
Conservation Easements	13,942 Acres (1%)
Private Lands or Unknown Ownership	588,691 Acres (53%)

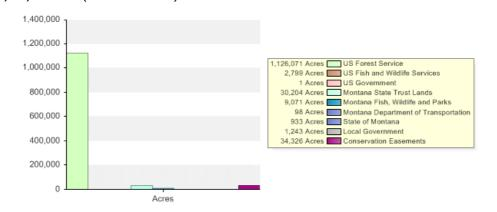
Montana Land Management Summary - PRAIRIE County

Natural Heritage Map Viewer. Montana Natural Heritage Program.

Retrieved on May 28, 2013, from http://mtnhp.org/mapviewer/LandManagementReport.aspx?v=0&d=PRAIRIE



RAVALLI County - 1,536,073 Acres (1.63% of Montana)



Land Management Summary	
🖃 🚞 Public Lands	1,170,420 Acres (76%)
🗉 🛅 US Forest Service	1,126,071 Acres (73%)
🗉 🛅 US Fish and Wildlife Services	2,799 Acres (<1%)
🗉 🛅 US Government	1 Acres (<1%)
표 🚞 Montana State Trust Lands	30,204 Acres (2%)
🗉 🚞 Montana Fish, Wildlife and Parks	9,071 Acres (<1%)
🗉 🛅 Montana Department of Transportation	98 Acres (<1%)
🗉 🚞 State of Montana	933 Acres (<1%)
🗉 🛅 Local Government	1,243 Acres (<1%)
Conservation Easements	34,326 Acres (2%)
Private Lands or Unknown Ownership	365,653 Acres (24%)

Citation for this report:

d Management Summ

Montana Land Management Summary - RAVALLI County

Natural Heritage Map Viewer. Montana Natural Heritage Program.

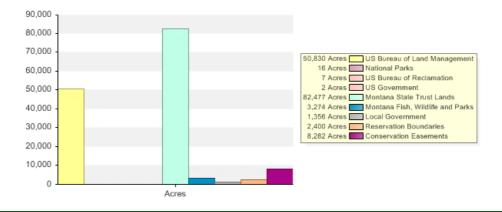
Retrieved on May 28, 2013, from http://mtnhp.org/mapviewer/LandManagementReport.aspx?v=0&d=RAVALLI

Report generated 5/28/2013 2:42:36 PM

Report generated 5/28/2013 2:42:39 PM



RICHLAND County - 1,345,830 Acres (1.43% of Montana)



Land Management Summary	
🗆 🗁 Public Lands	137,962 Acres (10%)
🗉 🛅 US Bureau of Land Management	50,830 Acres (4%)
🗉 🛅 National Parks	16 Acres (<1%)
🗉 🛅 US Bureau of Reclamation	7 Acres (<1%)
🗉 🛅 US Government	2 Acres (<1%)
🗉 🛅 Montana State Trust Lands	82,477 Acres (6%)
🗉 🛅 Montana Fish, Wildlife and Parks	3,274 Acres (<1%)
🗉 🚞 Local Government	1,356 Acres (<1%)
🗄 🚞 Reservation Boundaries	2,400 Acres (<1%)
E Conservation Easements	8,282 Acres (<1%)
Private Lands or Unknown Ownership	1,205,468 Acres (90%)

Citation for this report:

Montana Land Management Summary - RICHLAND County

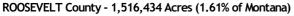
Natural Heritage Map Viewer. Montana Natural Heritage Program.

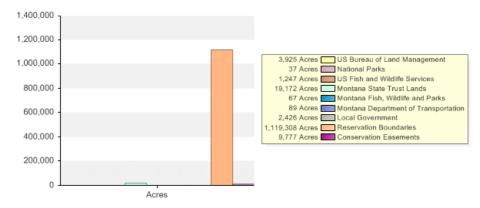
Retrieved on May 28, 2013, from http://mtnhp.org/mapviewer/LandManagementReport.aspx?v=0&d=RICHLAND



montana Lana management Juninal y

Report generated 5/28/2013 2:42:45 PM





Land Management Summary	
🖃 🚞 Public Lands	26,963 Acres (2%)
🗉 🛅 US Bureau of Land Management	3,925 Acres (<1%)
🗉 🚞 National Parks	37 Acres (<1%)
🗉 🛅 US Fish and Wildlife Services	1,247 Acres (<1%)
🗉 🛅 Montana State Trust Lands	19,172 Acres (1%)
포 🚞 Montana Fish, Wildlife and Parks	67 Acres (<1%)
표 🚞 Montana Department of Transportation	89 Acres (<1%)
🗉 🛅 Local Government	2,426 Acres (<1%)
🗄 🚞 Reservation Boundaries	1,119,308 Acres (74%)
🗄 🚞 Conservation Easements	9,777 Acres (<1%)
Private Lands or Unknown Ownership	370, 163 Acres (24%)

Citation for this report:

Montana Land Management Summary - ROOSEVELT County

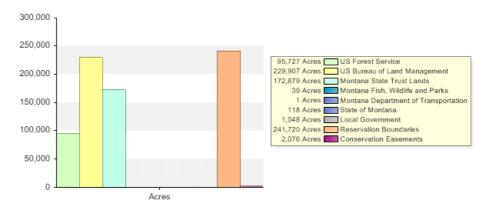
Natural Heritage Map Viewer. Montana Natural Heritage Program.

Retrieved on May 28, 2013, from http://mtnhp.org/mapviewer/LandManagementReport.aspx?v=0&d=ROOSEVELT

Report generated 5/28/2013 2:42:49 PM



ROSEBUD County - 3,216,879 Acres (3.42% of Montana)



Land Management Summary

🗆 🚞 Public Lands	499,719 Acres (16%)
🗉 🛅 US Forest Service	95,727 Acres (3%)
🗉 🛅 US Bureau of Land Management	229,907 Acres (7%)
🗉 🚞 Montana State Trust Lands	172,879 Acres (5%)
🗉 🚞 Montana Fish, Wildlife and Parks	39 Acres (<1%)
🗉 🛅 Montana Department of Transportation	1 Acres (<1%)
🗉 🛅 State of Montana	118 Acres (<1%)
🗉 🛅 Local Government	1,048 Acres (<1%)
🗄 🚞 Reservation Boundaries	241,720 Acres (8%)
🗄 🧰 Conservation Easements	2,076 Acres (<1%)
Private Lands or Unknown Ownership	2,475,440 Acres (77%)

Citation for this report:

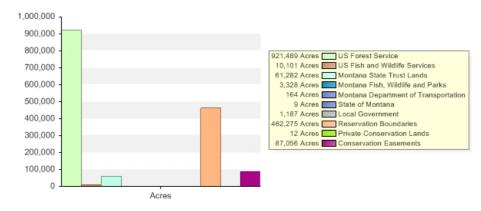
Montana Land Management Summary - ROSEBUD County

Natural Heritage Map Viewer. Montana Natural Heritage Program.

Retrieved on May 28, 2013, from http://mtnhp.org/mapviewer/LandManagementReport.aspx?v=0&d=ROSEBUD



SANDERS County - 1,785,462 Acres (1.9% of Montana)



Land Management Summary	
🗆 🗁 Public Lands	997,560 Acres (56%)
🗉 🛅 US Forest Service	921,489 Acres (52%)
🗉 🛅 US Fish and Wildlife Services	10, 101 Acres (<1%)
🗉 🚞 Montana State Trust Lands	61,282 Acres (3%)
🗉 🚞 Montana Fish, Wildlife and Parks	3,328 Acres (<1%)
🗉 🛅 Montana Department of Transportation	164 Acres (<1%)
🗉 🚞 State of Montana	9 Acres (<1%)
🗉 🛅 Local Government	1,187 Acres (<1%)
🗉 🚞 Reservation Boundaries	462,275 Acres (26%)
🗉 🚞 Private Conservation Lands	12 Acres (<1%)
🗉 🚞 Conservation Easements	87,056 Acres (5%)
Private Lands or Unknown Ownership	325,615 Acres (18%)

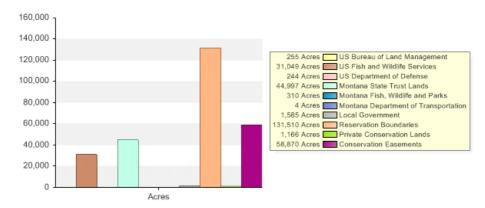
Citation for this report:

Montana Land Management Summary - SANDERS County Natural Heritage Map Viewer. Montana Natural Heritage Program. Retrieved on May 28, 2013, from http://mtnhp.org/mapviewer/LandManagementReport.aspx?v=0&d=SANDERS Report generated 5/28/2013 2:43:37 PM

Report generated 5/28/2013 2:43:41 PM



SHERIDAN County - 1,091,958 Acres (1.16% of Montana)



Land Management Summary

🗉 🚞 Public Lands	78,444 Acres (7%)
표 🛅 US Bureau of Land Management	255 Acres (<1%)
🗉 🛅 US Fish and Wildlife Services	31,049 Acres (3%)
🗉 🛅 US Department of Defense	244 Acres (<1%)
🗉 🛅 Montana State Trust Lands	44,997 Acres (4%)
🗉 🚞 Montana Fish, Wildlife and Parks	310 Acres (<1%)
🗉 🛅 Montana Department of Transportation	4Acres (<1%)
🗉 🚞 Local Government	1,585 Acres (<1%)
E 🛅 Reservation Boundaries	131,510 Acres (12%)
🗄 🛅 Private Conservation Lands	1,166 Acres (<1%)
E 🛅 Conservation Easements	58,870 Acres (5%)
Private Lands or Unknown Ownership	880,838 Acres (81%)

Citation for this report:

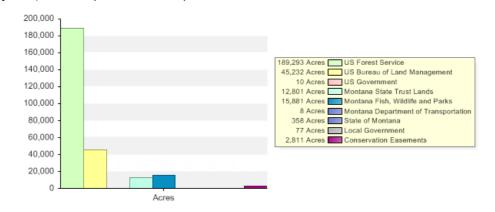
Montana Land Management Summary - SHERIDAN County

Natural Heritage Map Viewer. Montana Natural Heritage Program.

Retrieved on May 28, 2013, from http://mtnhp.org/mapviewer/LandManagementReport.aspx?v=0&d=SHERIDAN



SILVER BOW County - 460, 101 Acres (0.49% of Montana)



Land Management S	ummary
-------------------	--------

🗉 🚞 Public Lands	263,660 Acres (57%)
🗉 🛅 US Forest Service	189,293 Acres (41%)
🗉 🛅 US Bureau of Land Management	45,232 Acres (10%)
🗉 🛅 US Government	10 Acres (<1%)
🗉 🛅 Montana State Trust Lands	12,801 Acres (3%)
🗉 🛅 Montana Fish, Wildlife and Parks	15,881 Acres (3%)
🗉 🛅 Montana Department of Transportation	8 Acres (<1%)
🗉 🛅 State of Montana	358 Acres (<1%)
🗉 🛅 Local Government	77 Acres (<1%)
E Conservation Easements	2,811 Acres (<1%)
Private Lands or Unknown Ownership	196,441 Acres (43%)

Citation for this report:

Montana Land Management Summary - SILVER BOW County

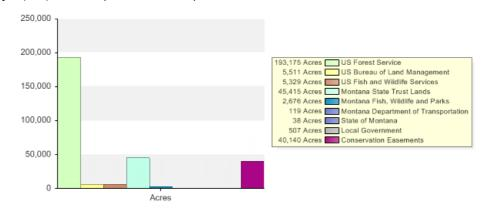
Natural Heritage Map Viewer. Montana Natural Heritage Program.

Retrieved on May 28, 2013, from http://mtnhp.org/mapviewer/LandWanagementReport.aspx?v=0&d=SILVER BOW

Report generated 5/28/2013 2:43:45 PM



STILLWATER County - 1,154,874 Acres (1.23% of Montana)



Land Management Summary	
🗉 🚞 Public Lands	252,770 Acres (22%)
🗉 🛅 US Forest Service	193, 175 Acres (17%)
🗉 🛅 US Bureau of Land Management	5,511 Acres (<1%)
🗉 🛅 US Fish and Wildlife Services	5,329 Acres (<1%)
🗉 🛅 Montana State Trust Lands	45,415 Acres (4%)
🗉 🛅 Montana Fish, Wildlife and Parks	2,676 Acres (<1%)
🗉 🛅 Montana Department of Transportation	119 Acres (<1%)
🗉 🛅 State of Montana	38 Acres (<1%)
🗉 🚞 Local Government	507 Acres (<1%)
🗉 🛅 Conservation Easements	40,140 Acres (3%)
Private Lands or Unknown Ownership	902, 104 Acres (78%)

Citation for this report:

Montana Land Management Summary - STILLWATER County

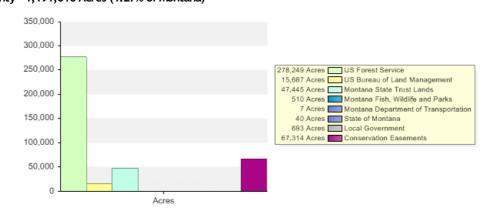
Natural Heritage Map Viewer. Montana Natural Heritage Program.

Retrieved on May 28, 2013, from http://mtnhp.org/mapviewer/LandManagementReport.aspx?v=0&d=STILLWATER

Report generated 5/28/2013 2:43:49 PM



SWEET GRASS County - 1,191,616 Acres (1.27% of Montana)



🖃 🚞 Public Lands	342,631 Acres (29%)
🗉 🛅 US Forest Service	278,249 Acres (23%)
🗉 🛅 US Bureau of Land Management	15,687 Acres (1%)
🗉 🛅 Montana State Trust Lands	47,445 Acres (4%)
🗉 🛅 Montana Fish, Wildlife and Parks	510 Acres (<1%)
🗉 🛅 Montana Department of Transportation	7 Acres (<1%)
🗉 🛅 State of Montana	40 Acres (<1%)
🗉 🚞 Local Government	693 Acres (<1%)
E Conservation Easements	67,314 Acres (6%)
Private Lands or Unknown Ownership	848,985 Acres (71%)

Citation for this report:

Montana Land Management Summary - SWEET GRASS County

Natural Heritage Map Viewer. Montana Natural Heritage Program.

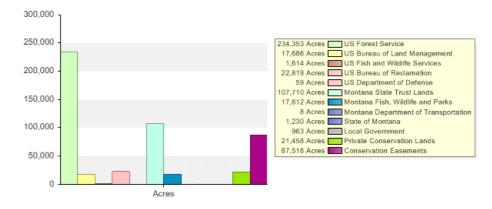
Retrieved on May 28, 2013, from http://mtnhp.org/mapviewer/LandManagementReport.aspx?v=0&d=SWEET GRASS

Report generated 5/28/2013 2:43:53 PM



Montana Land Management Summary

TETON County - 1,467,055 Acres (1.56% of Montana)



Land Management Summary

🗉 🚞 Public Lands	404,054 Acres (28%)
🗉 🛅 US Forest Service	234,353 Acres (16%)
🗉 🛅 US Bureau of Land Management	17,686 Acres (1%)
🗉 🛅 US Fish and Wildlife Services	1,614 Acres (<1%)
🗉 🛅 US Bureau of Reclamation	22,819 Acres (2%)
🗉 🚞 US Department of Defense	59 Acres (<1%)
🗉 🚞 Montana State Trust Lands	107,710 Acres (7%)
🗉 🚞 Montana Fish, Wildlife and Parks	17,612 Acres (1%)
🗉 🚞 Montana Department of Transportation	8 Acres (<1%)
🗉 🚞 State of Montana	1,230 Acres (<1%)
🗄 🛅 Local Government	963 Acres (<1%)
🗉 🚞 Private Conservation Lands	21,458 Acres (1%)
Conservation Easements	87,518 Acres (6%)
Private Lands or Unknown Ownership	1,041,543 Acres (71%)

Citation for this report:

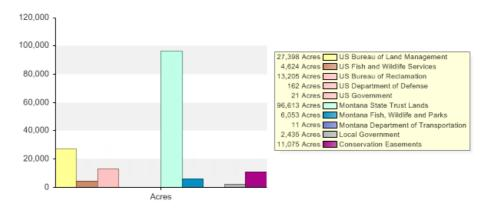
Montana Land Management Summary - TETON County Natural Heritage Map Viewer. Montana Natural Heritage Program. Retrieved on May 28, 2013, from http://mtnhp.org/mapviewer/LandManagementReport.aspx?v=0&d=TETON Report generated 5/28/2013 2:43:57 PM

Report generated 5/28/2013 2:44:02 PM



Montana Land Management Summary

TOOLE County - 1,245,182 Acres (1.32% of Montana)



Land Management Summary

🖃 🚞 Public Lands	150,522 Acres (12%)
🗉 🛅 US Bureau of Land Management	27,398 Acres (2%)
🗉 🛅 US Fish and Wildlife Services	4,624 Acres (<1%)
🗉 🛅 US Bureau of Reclamation	13,205 Acres (1%)
🗉 🛅 US Department of Defense	162 Acres (<1%)
🗉 🚞 US Government	21 Acres (<1%)
🗉 🚞 Montana State Trust Lands	96,613 Acres (8%)
🗉 🚞 Montana Fish, Wildlife and Parks	6,053 Acres (<1%)
🗉 🛅 Montana Department of Transportation	11 Acres (<1%)
🗉 🛅 Local Government	2,435 Acres (<1%)
Conservation Easements	11,075 Acres (<1%)
Private Lands or Unknown Ownership	1,094,660 Acres (88%)

Citation for this report:

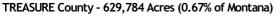
Montana Land Management Summary - TOOLE County

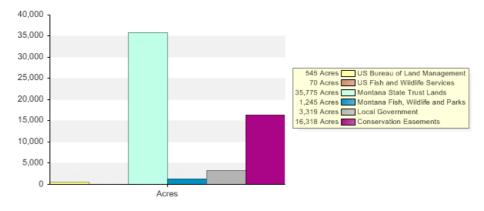
Natural Heritage Map Viewer. Montana Natural Heritage Program.

Retrieved on May 28, 2013, from http://mtnhp.org/mapviewer/LandManagementReport.aspx?v=0&d=TOOLE







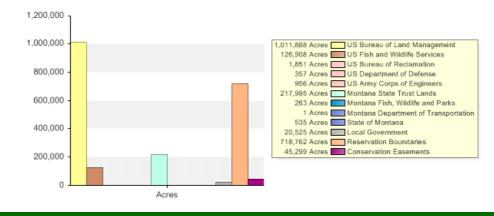


🛛 🚞 Public Lands	40,954 Acres (7%)
■ Capite Lands ■ □ US Bureau of Land Management	545 Acres (<1%)
■ ☐ US Fish and Wildlife Services	70 Acres (<1%)
🗉 🛅 Montana State Trust Lands	35,775 Acres (6%)
🗉 🛅 Montana Fish, Wildlife and Parks	1,245 Acres (<1%)
🗉 🛅 Local Government	3,319 Acres (<1%)
Conservation Easements	16,318 Acres (3%)
ivate Lands or Unknown Ownership	588,830 Acres (93%)

Montana Land Management Summary - TREASURE County Natural Heritage Map Viewer. Montana Natural Heritage Program. Retrieved on May 28, 2013, from http://mtnhp.org/mapviewer/LandManagementReport.aspx?v=0&d=TREASURE



VALLEY County - 3,239,343 Acres (3.44% of Montana)



Land Management Summary

🗉 🚞 Public Lands	1,381,279 Acres (43%)
🗉 🛅 US Bureau of Land Management	1,011,888 Acres (31%)
🗉 🛅 US Fish and Wildlife Services	126,908 Acres (4%)
🗉 🛅 US Bureau of Reclamation	1,851 Acres (<1%)
🗉 🛅 US Department of Defense	357 Acres (<1%)
🗉 🛅 US Army Corps of Engineers	956 Acres (<1%)
🗉 🚞 Montana State Trust Lands	217,995 Acres (7%)
🗉 🛅 Montana Fish, Wildlife and Parks	263 Acres (<1%)
🗉 🚞 Montana Department of Transportation	1 Acres (<1%)
🗉 🚞 State of Nontana	535 Acres (<1%)
🗄 🛅 Local Government	20,525 Acres (<1%)
🗉 🚞 Reservation Boundaries	718,762 Acres (22%)
Conservation Easements	45,299 Acres (1%)
Private Lands or Unknown Ownership	1,139,302 Acres (35%)

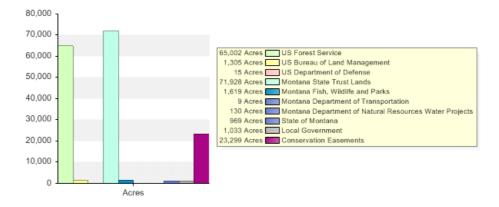
Citation for this report:

Montana Land Management Summary - VALLEY County Natural Heritage Map Viewer. Montana Natural Heritage Program. Retrieved on May 28, 2013, from http://mtnhp.org/mapviewer/LandManagementReport.aspx?v=0&d=VALLEY Report generated 5/28/2013 2:44:11 PM

Report generated 5/28/2013 2:44:16 PM



WHEATLAND County - 914,054 Acres (0.97% of Montana)



Land Management Summary

🗉 🗁 Public Lands	142,010 Acres (16%)
🗉 🛅 US Forest Service	65,002 Acres (7%)
🗉 🛅 US Bureau of Land Management	1,305 Acres (<1%)
🗉 🛅 US Department of Defense	15 Acres (<1%)
🗉 🛅 Montana State Trust Lands	71,928 Acres (8%)
🗉 🛅 Montana Fish, Wildlife and Parks	1,619 Acres (<1%)
🗉 🛅 Montana Department of Transportation	9 Acres (<1%)
🗉 🛅 Montana Department of Natural Resources Water Projects	130 Acres (<1%)
🗉 🛅 State of Montana	969 Acres (<1%)
🗉 🚞 Local Government	1,033 Acres (<1%)
Conservation Easements	23,299 Acres (3%)
rivate Lands or Unknown Ownership	772,044 Acres (84%)

Citation for this report:

Montana Land Management Summary - WHEATLAND County

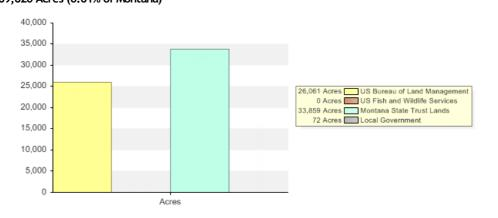
Natural Heritage Map Viewer. Montana Natural Heritage Program.

Retrieved on May 28, 2013, from http://mtnhp.org/mapviewer/LandManagementReport.aspx?v=0&d=WHEATLAND

Report generated 5/28/2013 2:44:20 PM



WIBAUX County - 569,620 Acres (0.61% of Montana)



Land Management Summary	
🗏 🗁 Public Lands	59,992 Acres (11%)
🗉 🛅 US Bureau of Land Management	26,061 Acres (5%)
🗉 🛅 US Fish and Wildlife Services	Acres (<1%)
🗉 🛅 Montana State Trust Lands	33,859 Acres (6%)
🗉 🛅 Local Government	72 Acres (<1%)
Private Lands or Unknown Ownership	509,628 Acres (89%)
Citation for this report:	

tation for this report:

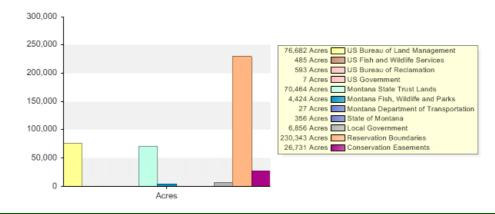
Montana Land Management Summary - WIBAUX County

Natural Heritage Map Viewer. Montana Natural Heritage Program. Retrieved on May 28, 2013, from http://mtnhp.org/mapviewer/LandManagementReport.aspx?v=0&d=WIBAUX

Report generated 5/28/2013 2:44:24 PM



YELLOWSTONE County - 1,695,240 Acres (1.8% of Montana)



Land Management Summary

🗉 🗁 Public Lands	159,894 Acres (9%)
🗉 🛅 US Bureau of Land Management	76,682 Acres (5%)
US Fish and Wildlife Services	485 Acres (<1%)
🗉 🛅 US Bureau of Reclamation	593 Acres (<1%)
🗉 🛅 US Government	7 Acres (<1%)
🗉 🛅 Montana State Trust Lands	70,464 Acres (4%)
🗉 🛅 Montana Fish, Wildlife and Parks	4,424 Acres (<1%)
🗉 🛅 Montana Department of Transportation	27 Acres (<1%)
🗉 🛅 State of Montana	356 Acres (<1%)
🗉 🛅 Local Government	6,856 Acres (<1%)
🗉 🚞 Reservation Boundaries	230,343 Acres (14%)
🗉 🗀 Conservation Easements	26,731 Acres (2%)
Private Lands or Unknown Ownership	1,305,003 Acres (77%)

Citation for this report:

Montana Land Management Summary - YELLOWSTONE County

Natural Heritage Map Viewer. Montana Natural Heritage Program.

Retrieved on May 28, 2013, from http://mtnhp.org/mapviewer/LandManagementReport.aspx?v=0&d=YELLOWSTONE



Statewide - 94,030,770 Acres (100% of Montana)

Land Management Summar	
Land Management Julina	v

🗆 🗁 Public Lands	33,255,527 Acres (35%)
🗉 🛅 US Forest Service	17,056,614 Acres (18%)
🗉 🛅 US Bureau of Land Management	8,007,654 Acres (9%)
🗉 🛅 National Parks	1, 188, 549 Acres (1%)
🗉 🛅 US Fish and Wildlife Services	926,920 Acres (<1%)
🗉 🛅 US Bureau of Reclamation	137,159 Acres (<1%)
🗉 🛅 US Department of Agriculture	71,533 Acres (<1%)
🗉 🛅 US Department of Defense	8,640 Acres (<1%)
🗉 🛅 US Army Corps of Engineers	3,168 Acres (<1%)
🗉 🛅 US Government	394 Acres (<1%)
🗉 🛅 Montana State Trust Lands	5, 193, 317 Acres (6%)
🗉 🛅 Montana Fish, Wildlife and Parks	420,095 Acres (<1%)
🗉 🛅 Montana University System	16,113 Acres (<1%)
🗉 🛅 Montana Department of Corrections	35,167 Acres (<1%)
🗉 🛅 Montana Department of Transportation	4,116 Acres (<1%)
🗉 🛅 Montana Department of Natural Resources Water Projects	5,709 Acres (<1%)
🖽 🚞 State of Montana	48,049 Acres (<1%)
🗉 🚞 Local Government	132,330 Acres (<1%)
🗄 🚞 Reservation Boundaries	8,467,603 Acres (9%)
🗄 🚞 Private Conservation Lands	226,942 Acres (<1%)
Conservation Easements	2,182,215 Acres (2%)
Private Lands or Unknown Ownership	52,080,698 Acres (55%)

Citation for this report:

Montana Land Management Summary - Statewide

Natural Heritage Map Viewer. Montana Natural Heritage Program.

Retrieved on May 28, 2013, from http://mtnhp.org/mapviewer/LandManagementReport.aspx?v=-1

Report generated 5/28/2013 2:44:30 PM